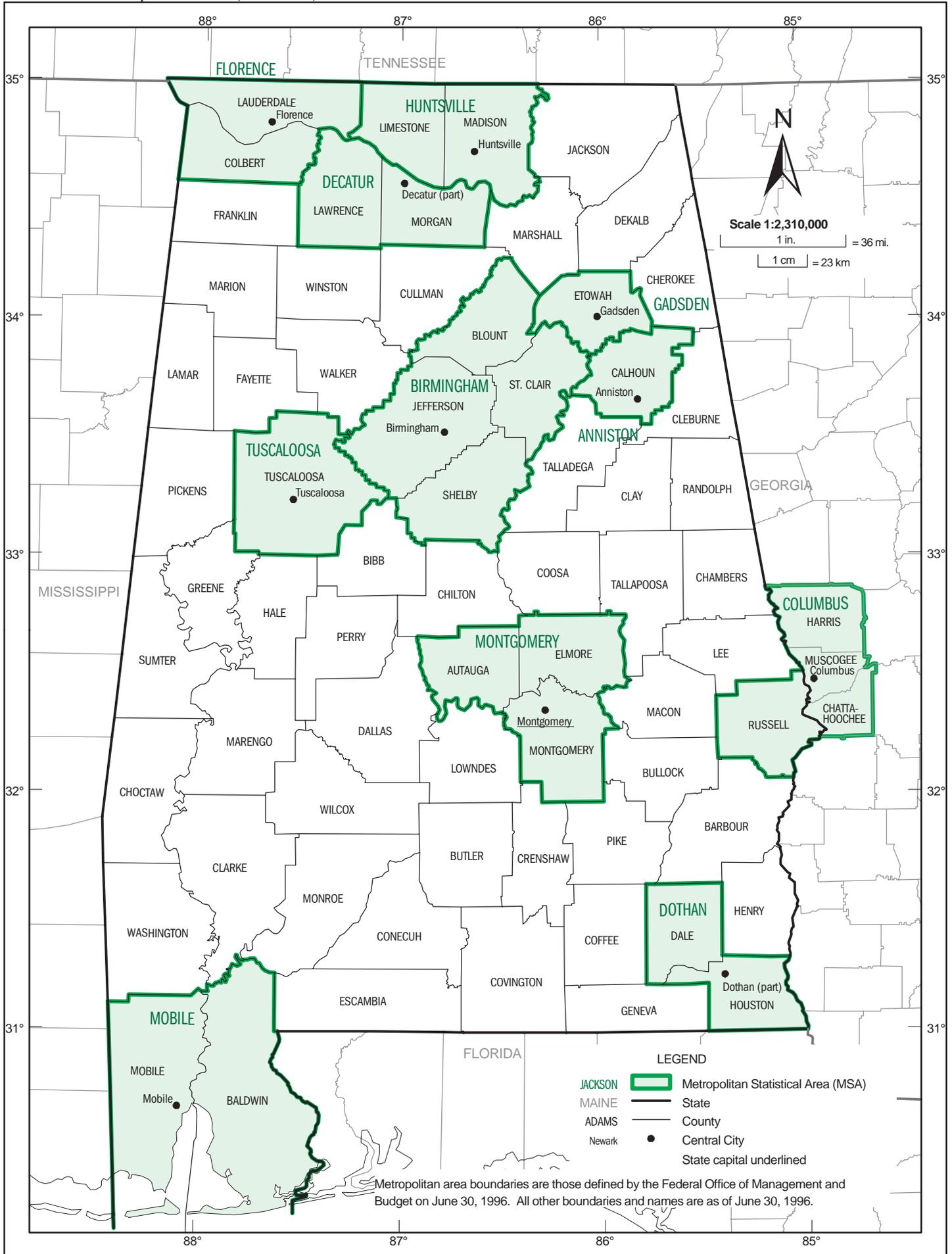


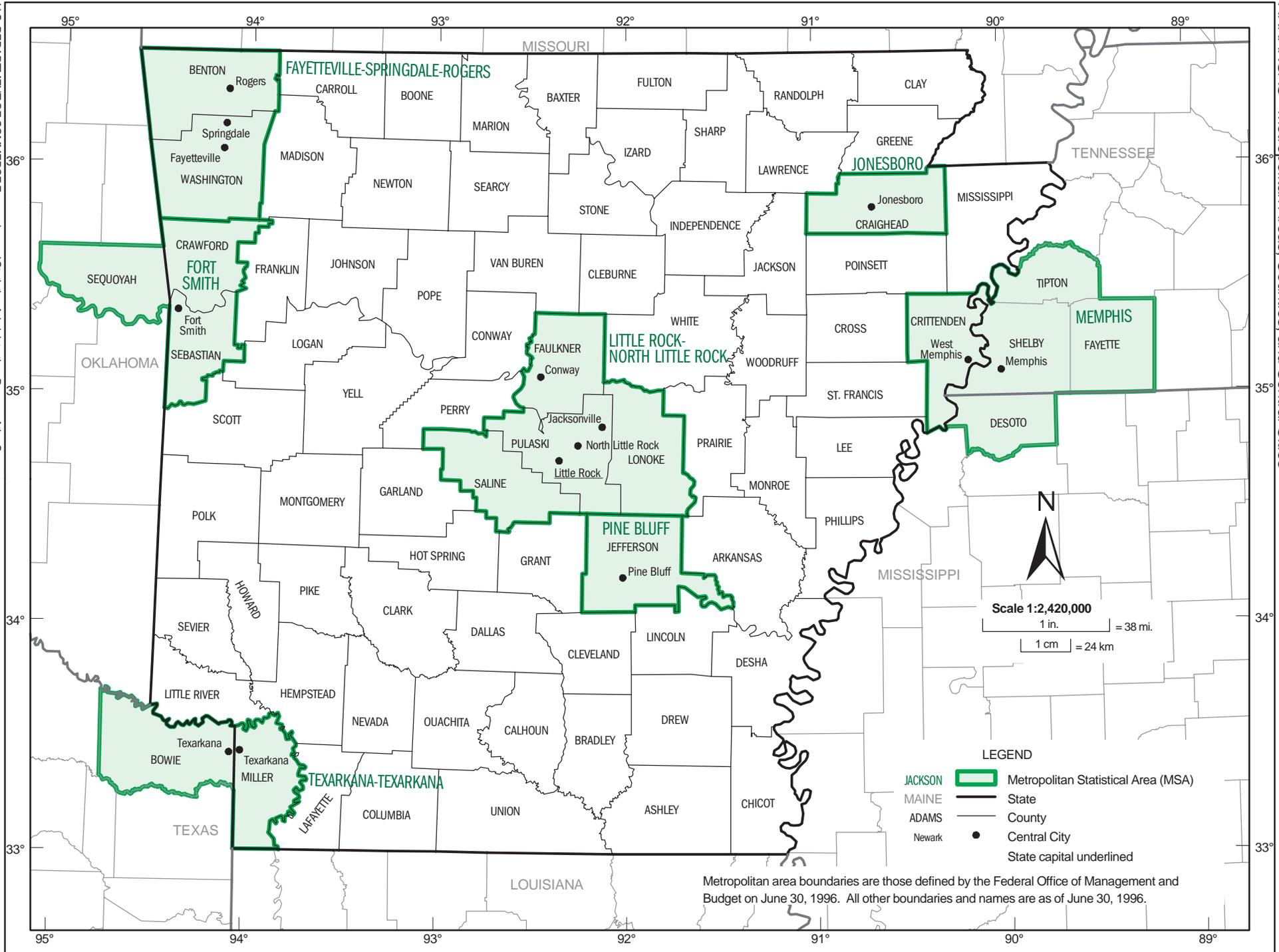
Scale 1:15,800,000
 1 in. = 249 mi.
 1 cm = 158 km

- LEGEND**
- Metropolitan Statistical Area (MSA)
 - International
 - Borough
 - Central City
 - State capital

Metropolitan area boundaries are those defined by the Federal Office of Management and Budget on June 30, 1996. All other boundaries and names are as of June 30, 1996.

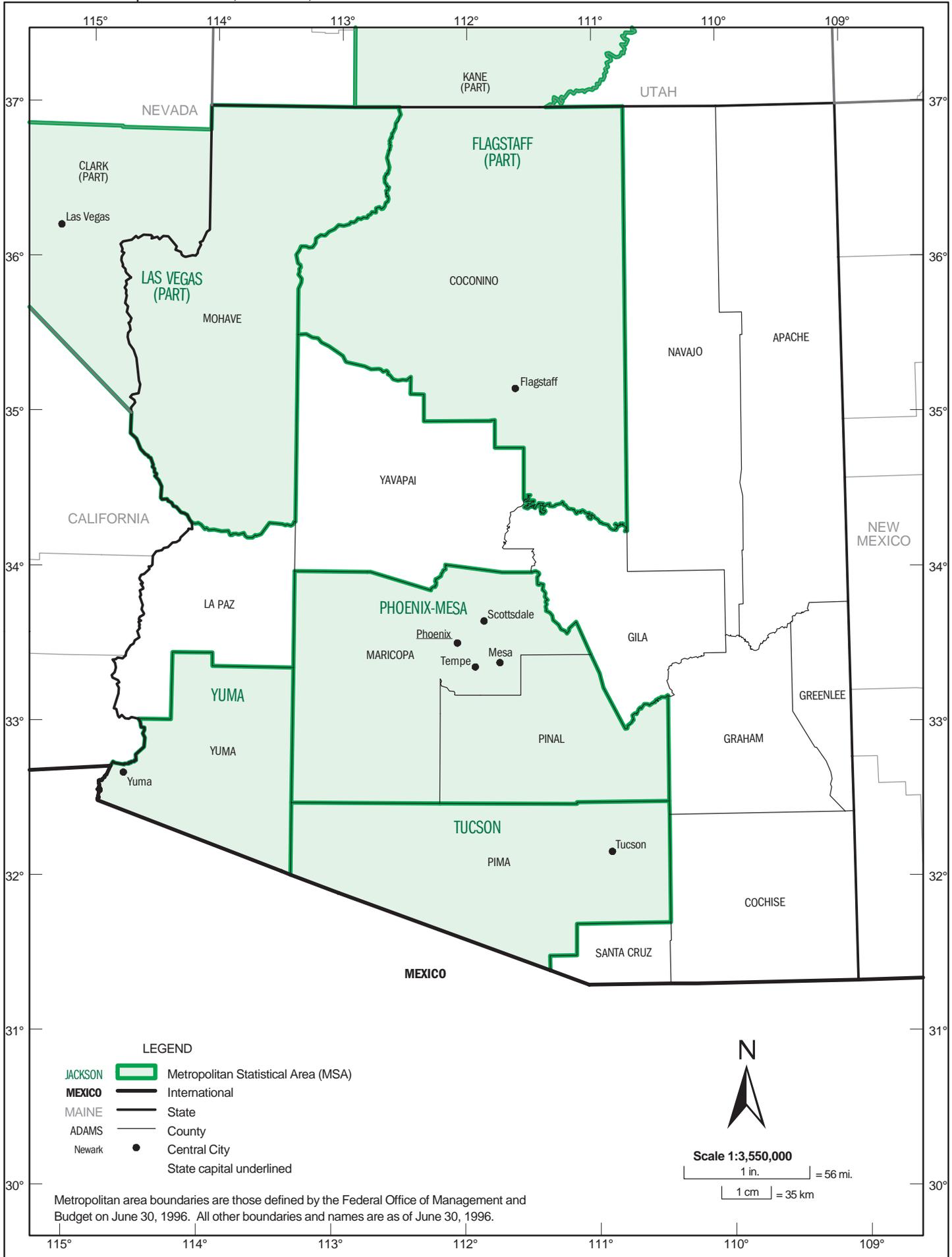
ALABAMA –Metropolitan Areas, Counties, and Central Cities



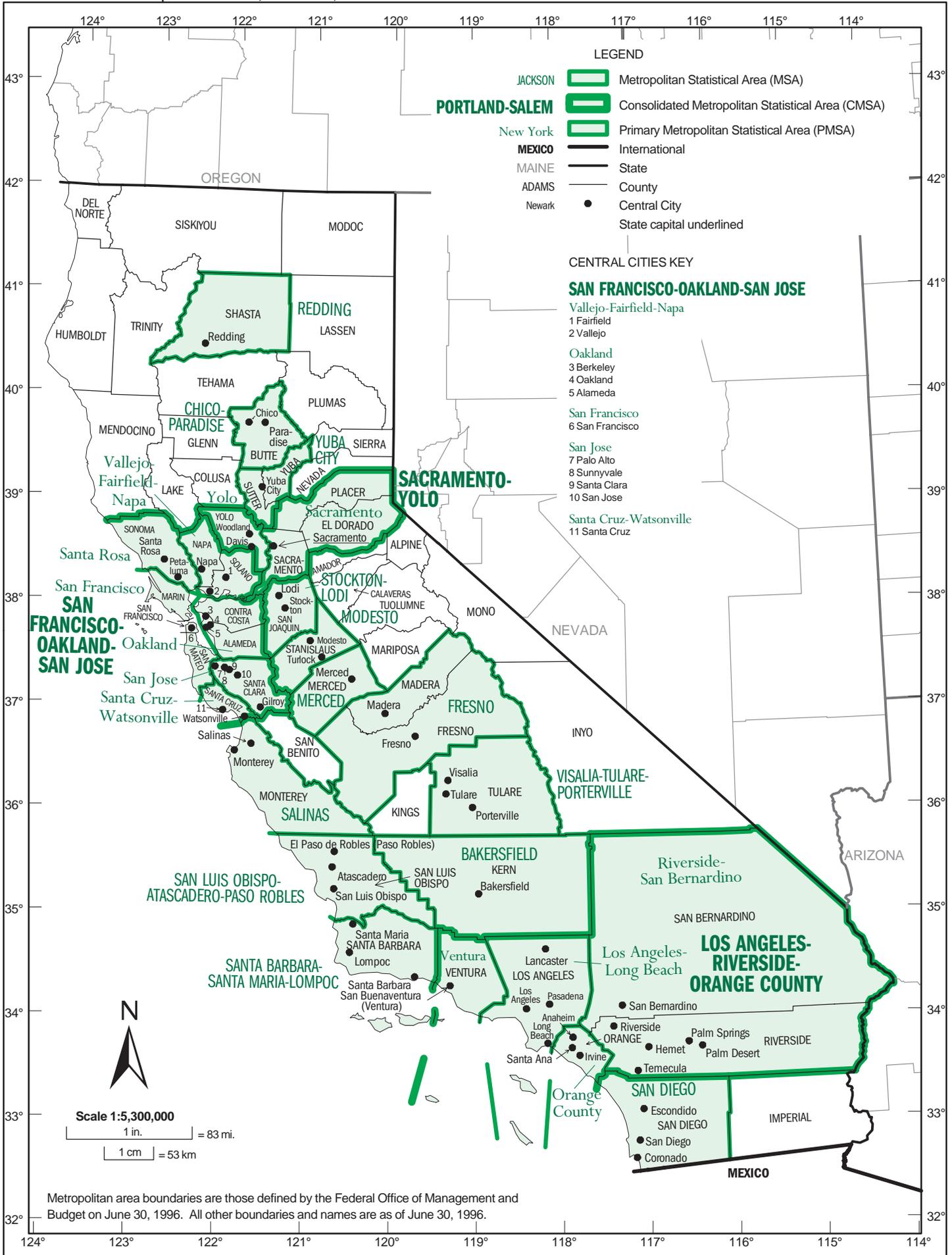


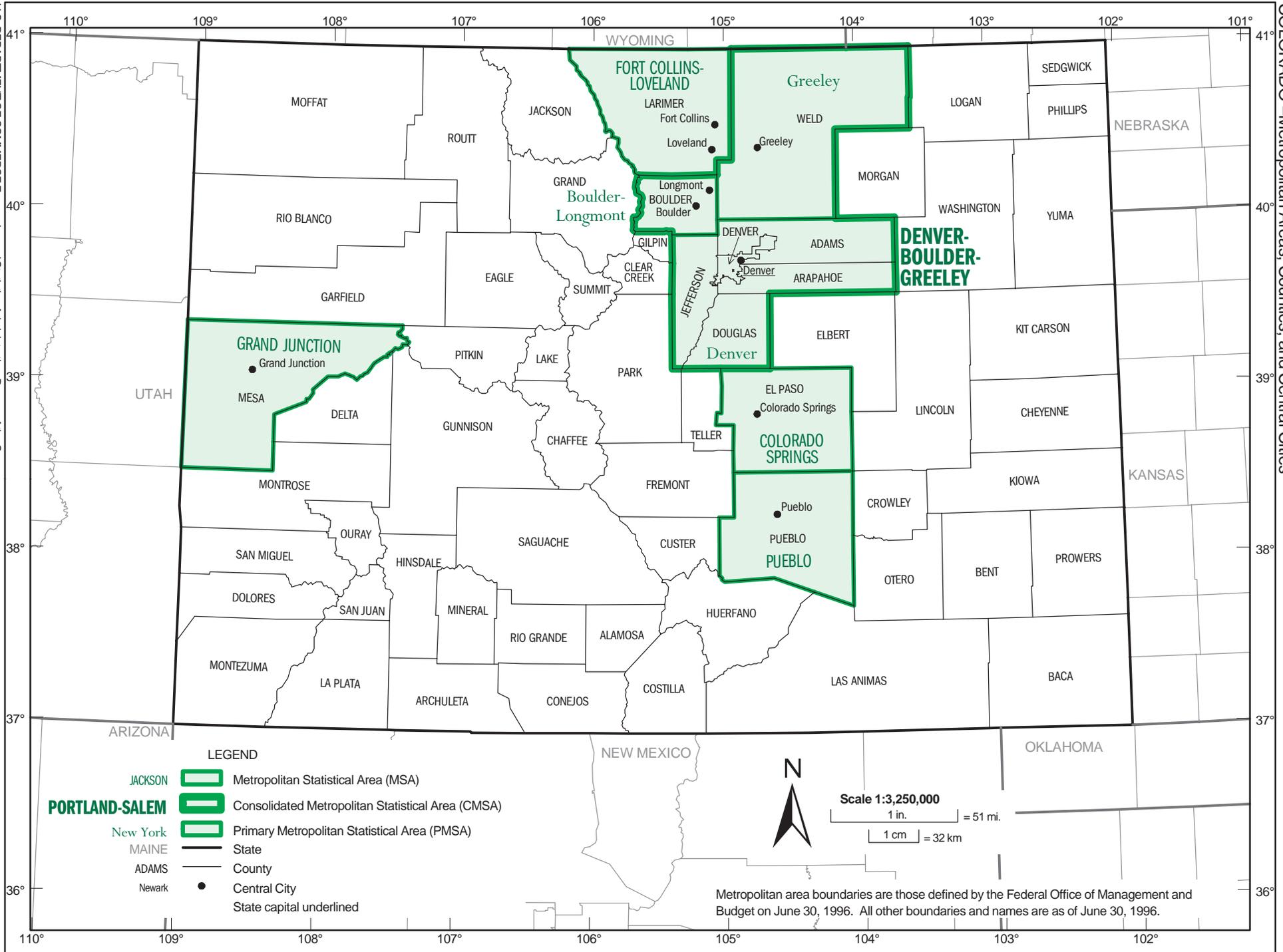
Metropolitan area boundaries are those defined by the Federal Office of Management and Budget on June 30, 1996. All other boundaries and names are as of June 30, 1996.

ARIZONA – Metropolitan Areas, Counties, and Central Cities



CALIFORNIA –Metropolitan Areas, Counties, and Central Cities





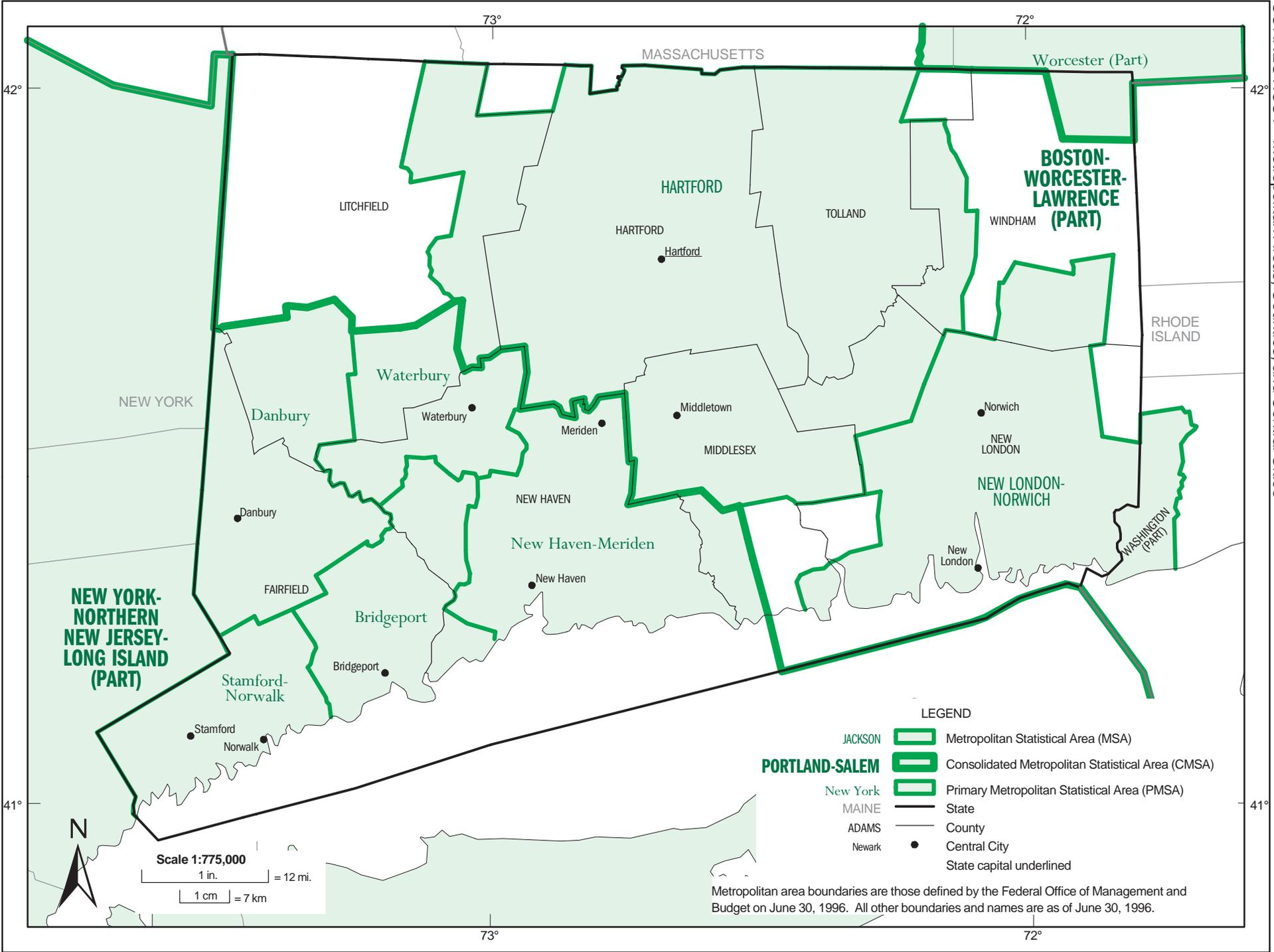
LEGEND

- Metropolitan Statistical Area (MSA)
 - Consolidated Metropolitan Statistical Area (CMSA)
 - Primary Metropolitan Statistical Area (PMSA)
 - State
 - County
 - Central City
 - State capital
- JACKSON** **PORTLAND-SALEM** **New York** **MAINE** **ADAMS** **Newark**

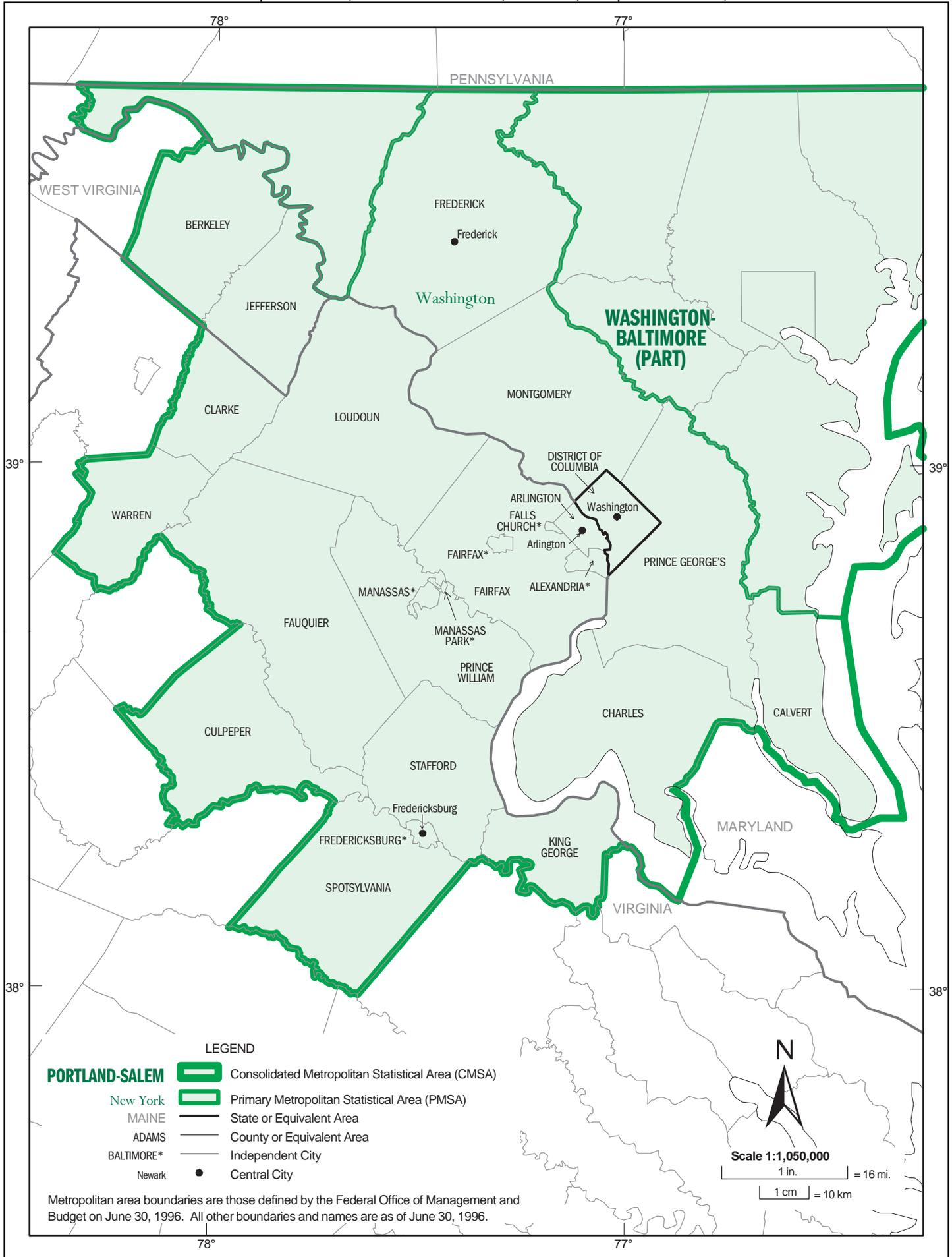


Scale 1:3,250,000
 1 in. = 51 mi.
 1 cm = 32 km

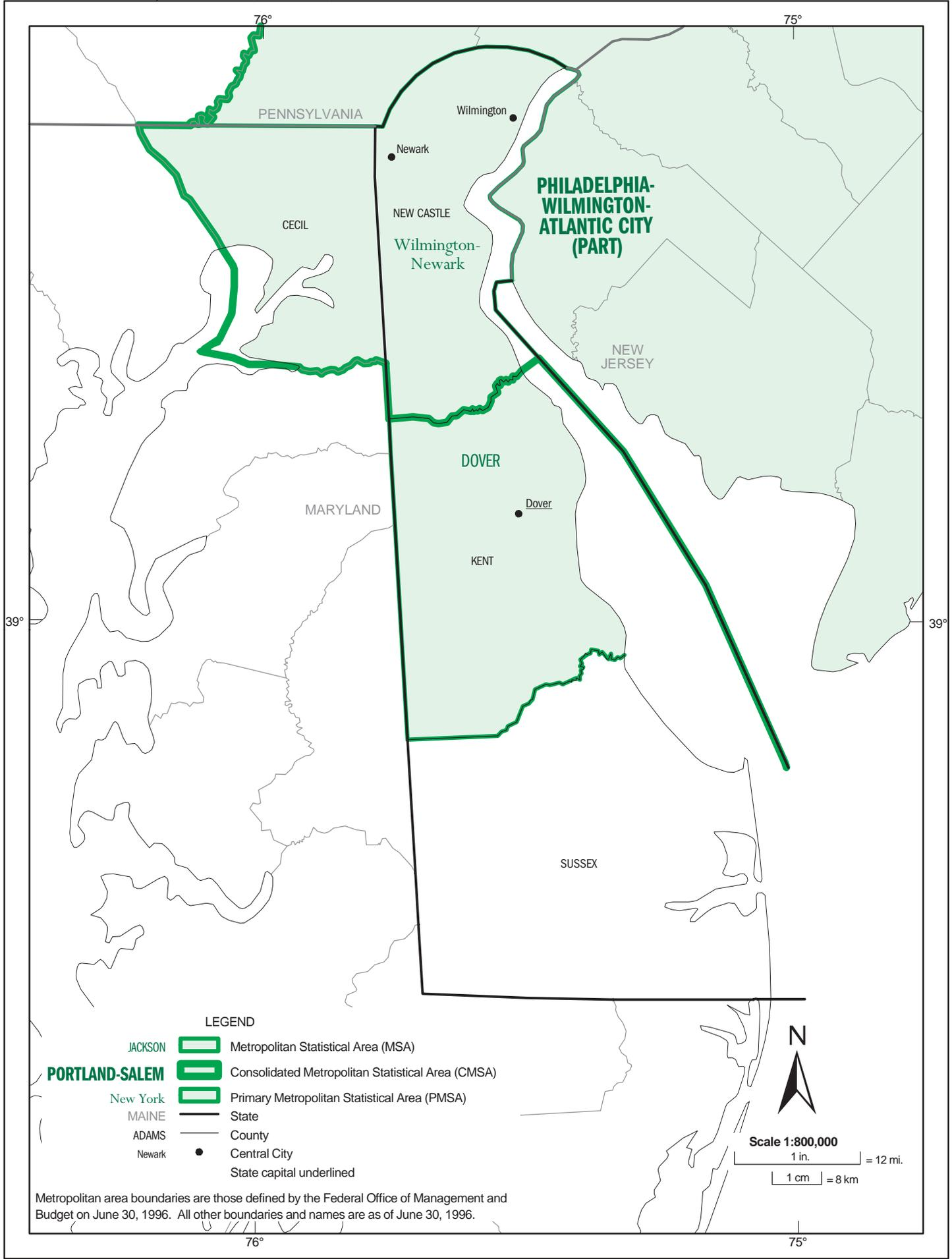
Metropolitan area boundaries are those defined by the Federal Office of Management and Budget on June 30, 1996. All other boundaries and names are as of June 30, 1996.



DISTRICT OF COLUMBIA –Metropolitan Area, District of Columbia, Counties, Independent Cities, and Central Cities



DELAWARE –Metropolitan Areas, Counties, and Central Cities



LEGEND

- JACKSON  Metropolitan Statistical Area (MSA)
- PORTLAND-SALEM**  Consolidated Metropolitan Statistical Area (CMSA)
- New York  Primary Metropolitan Statistical Area (PMSA)
- MAINE  State
- ADAMS  County
- Newark  Central City
-  State capital underlined

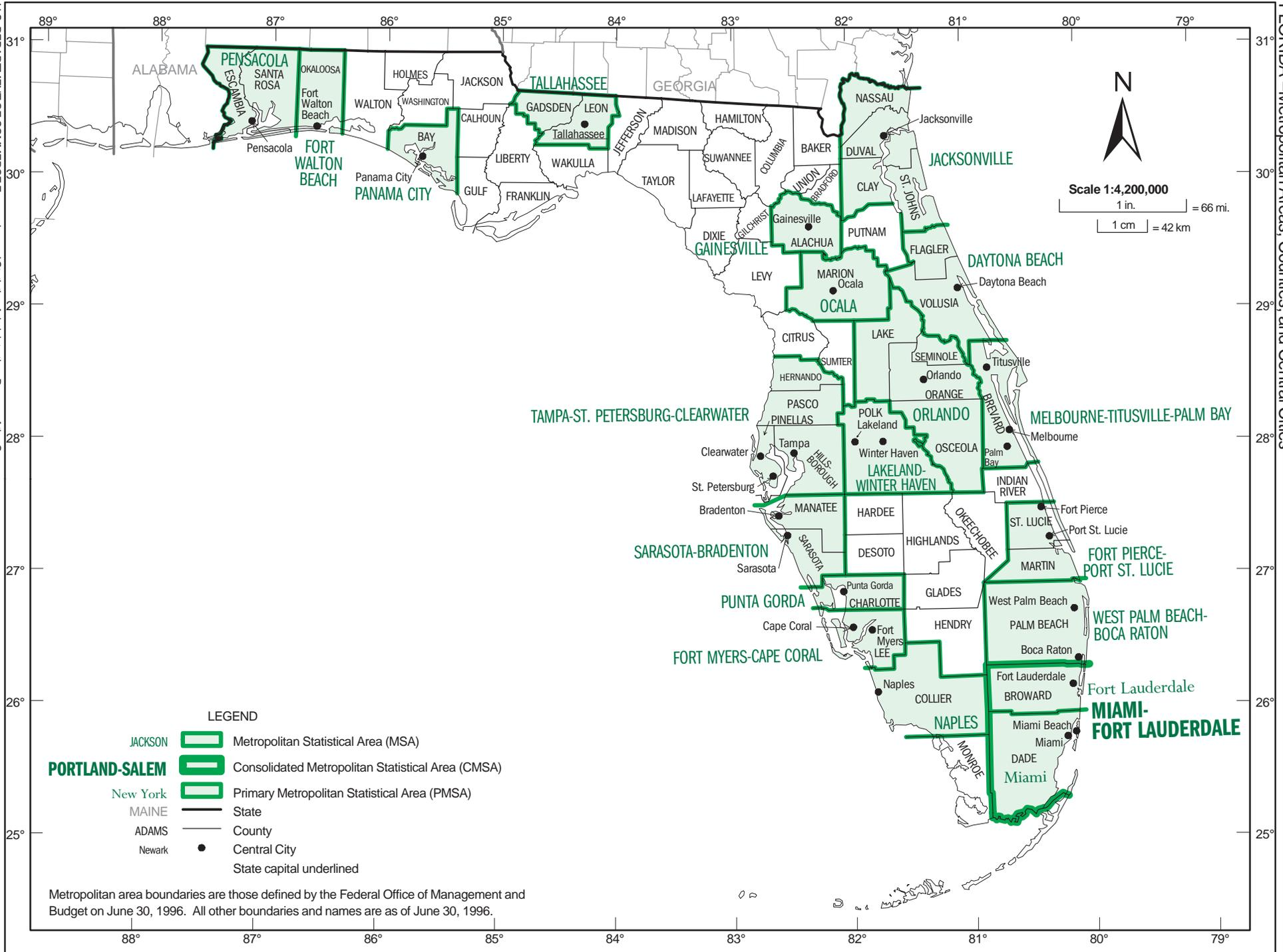
Metropolitan area boundaries are those defined by the Federal Office of Management and Budget on June 30, 1996. All other boundaries and names are as of June 30, 1996.

N

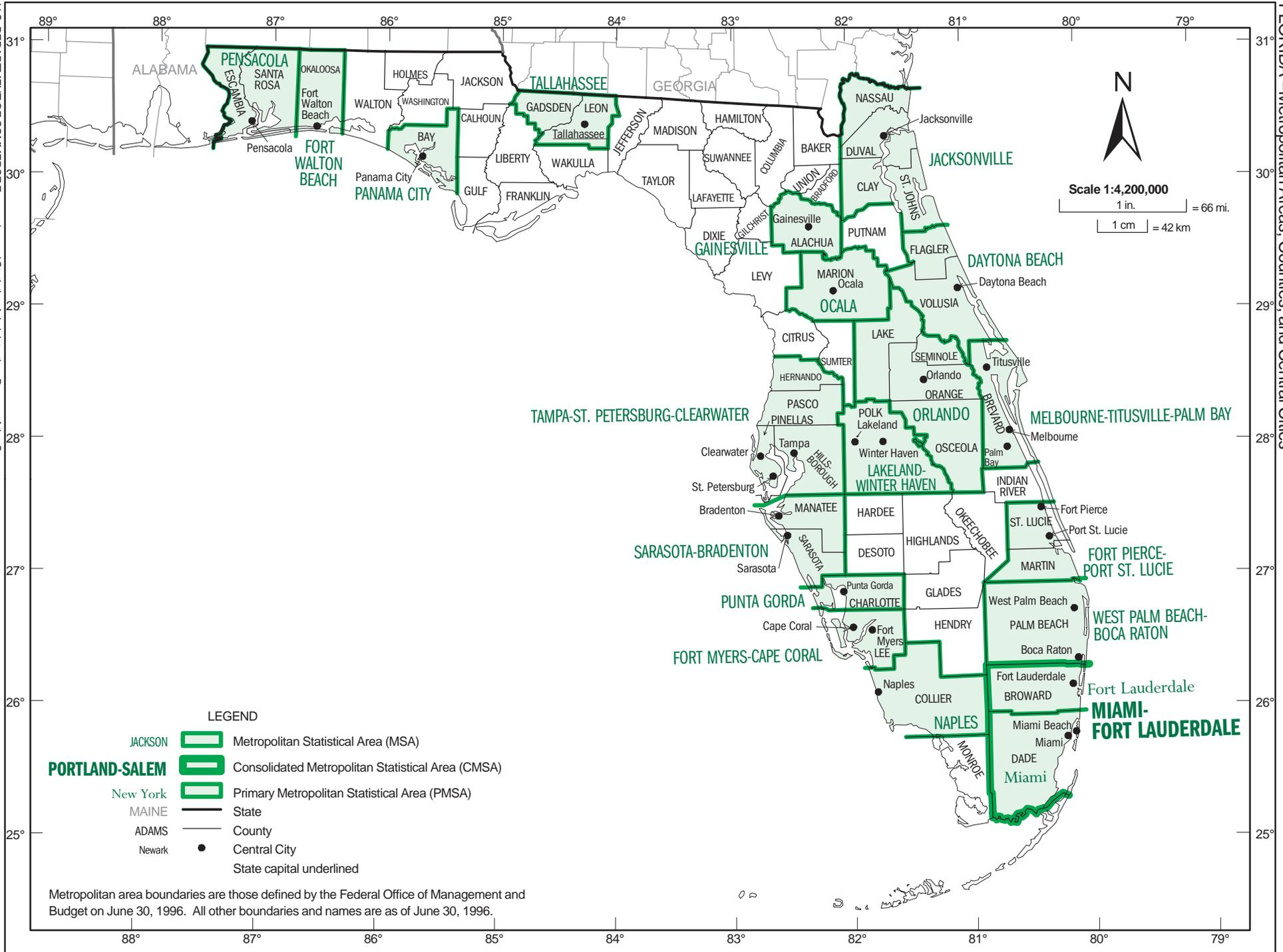
Scale 1:800,000

1 in. = 12 mi.

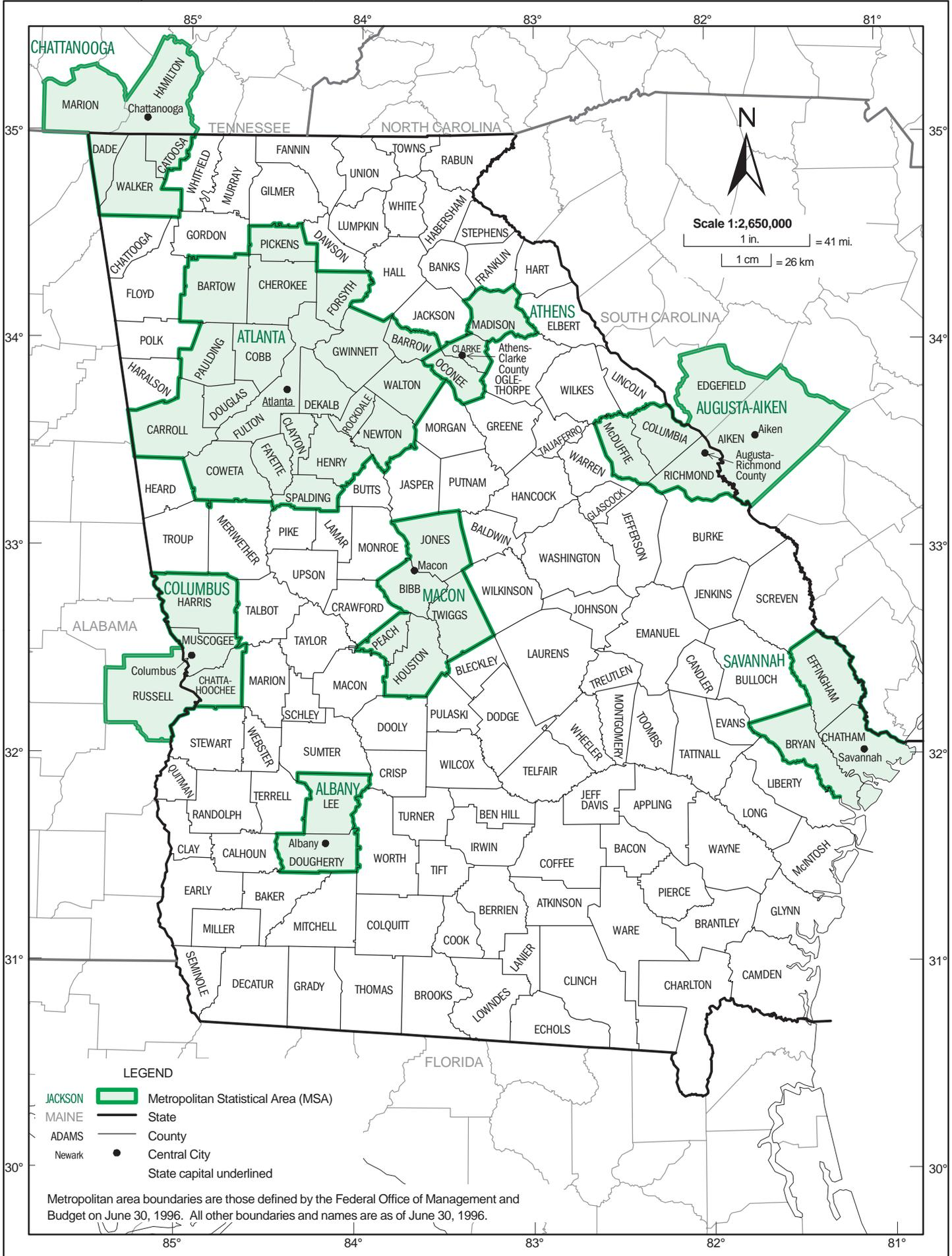
1 cm = 8 km

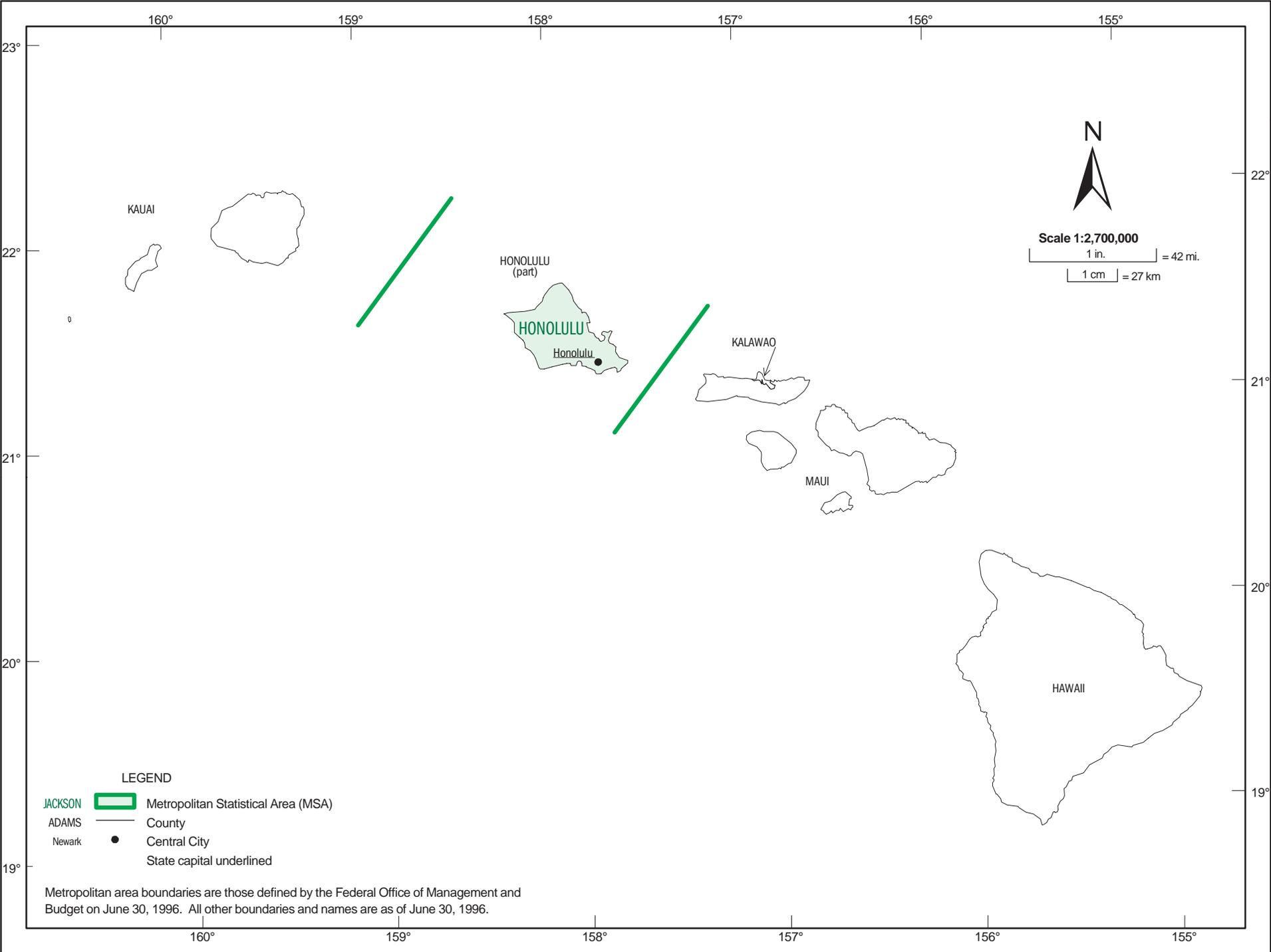


Scale 1:4,200,000
 1 in. = 66 mi.
 1 cm = 42 km

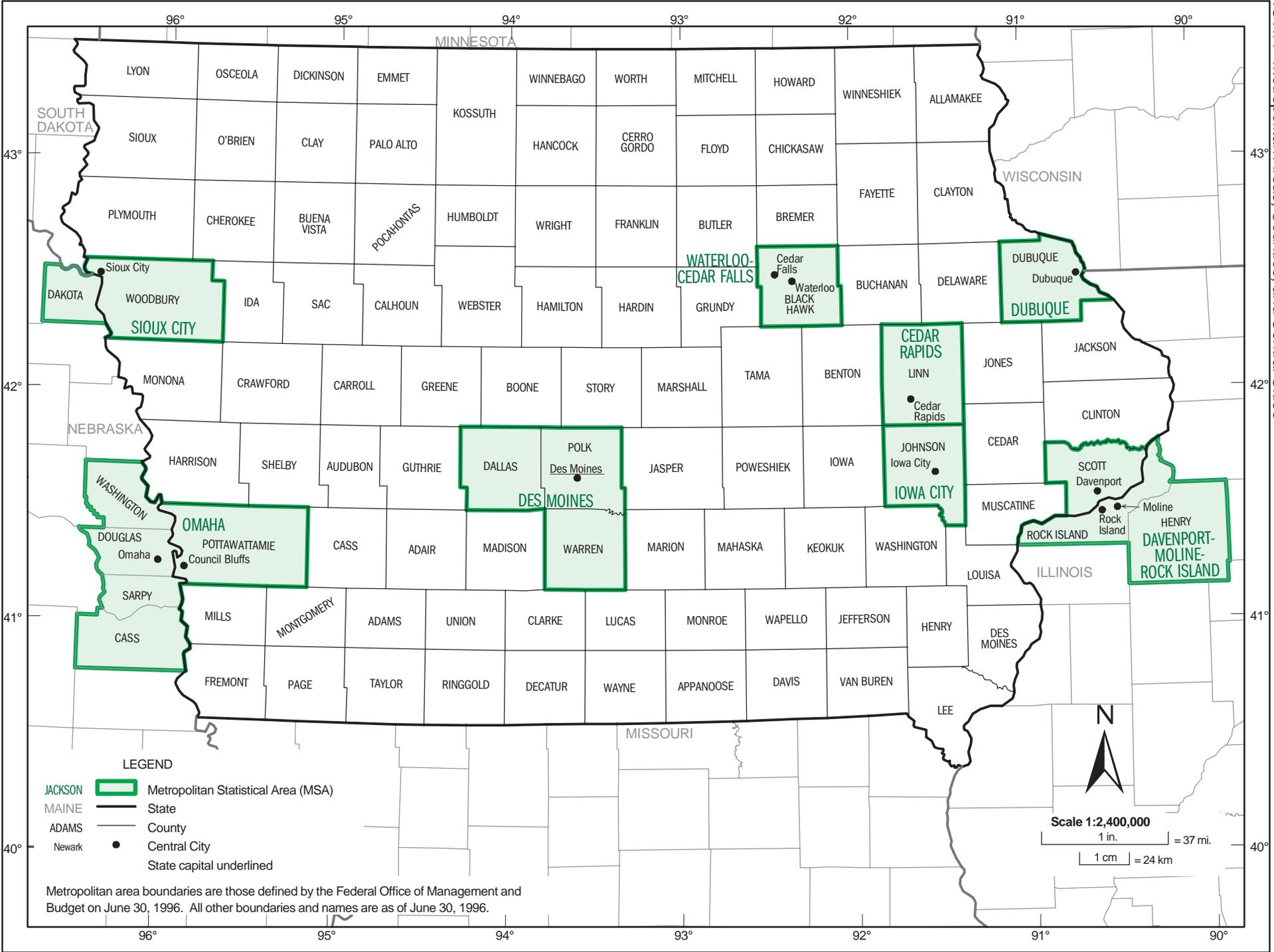


GEORGIA –Metropolitan Areas, Counties, and Central Cities





Metropolitan area boundaries are those defined by the Federal Office of Management and Budget on June 30, 1996. All other boundaries and names are as of June 30, 1996.



LEGEND

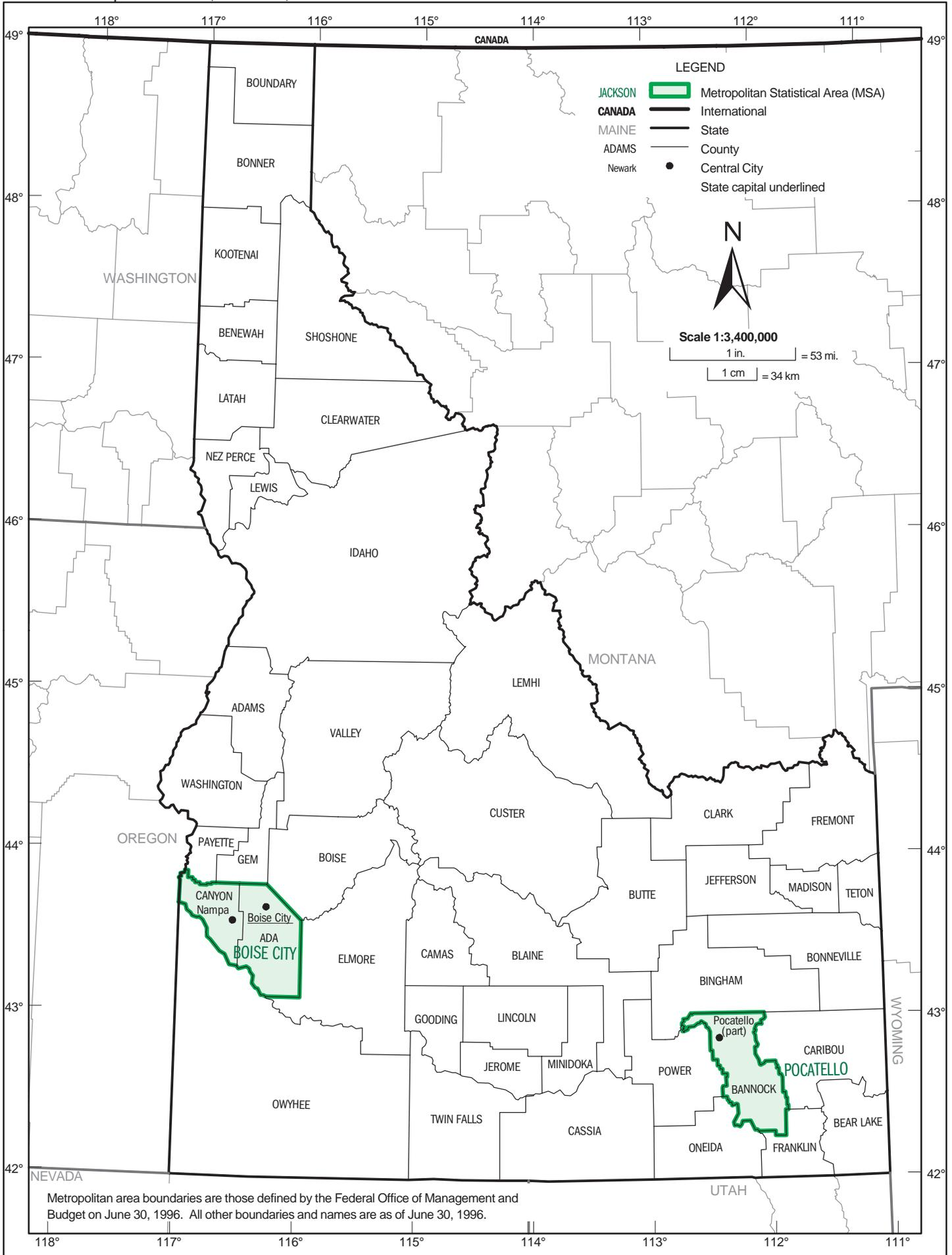
- JACKSON Metropolitan Statistical Area (MSA)
- MAINE State
- ADAMS County
- Newark Central City
- Newark State capital

Metropolitan area boundaries are those defined by the Federal Office of Management and Budget on June 30, 1996. All other boundaries and names are as of June 30, 1996.

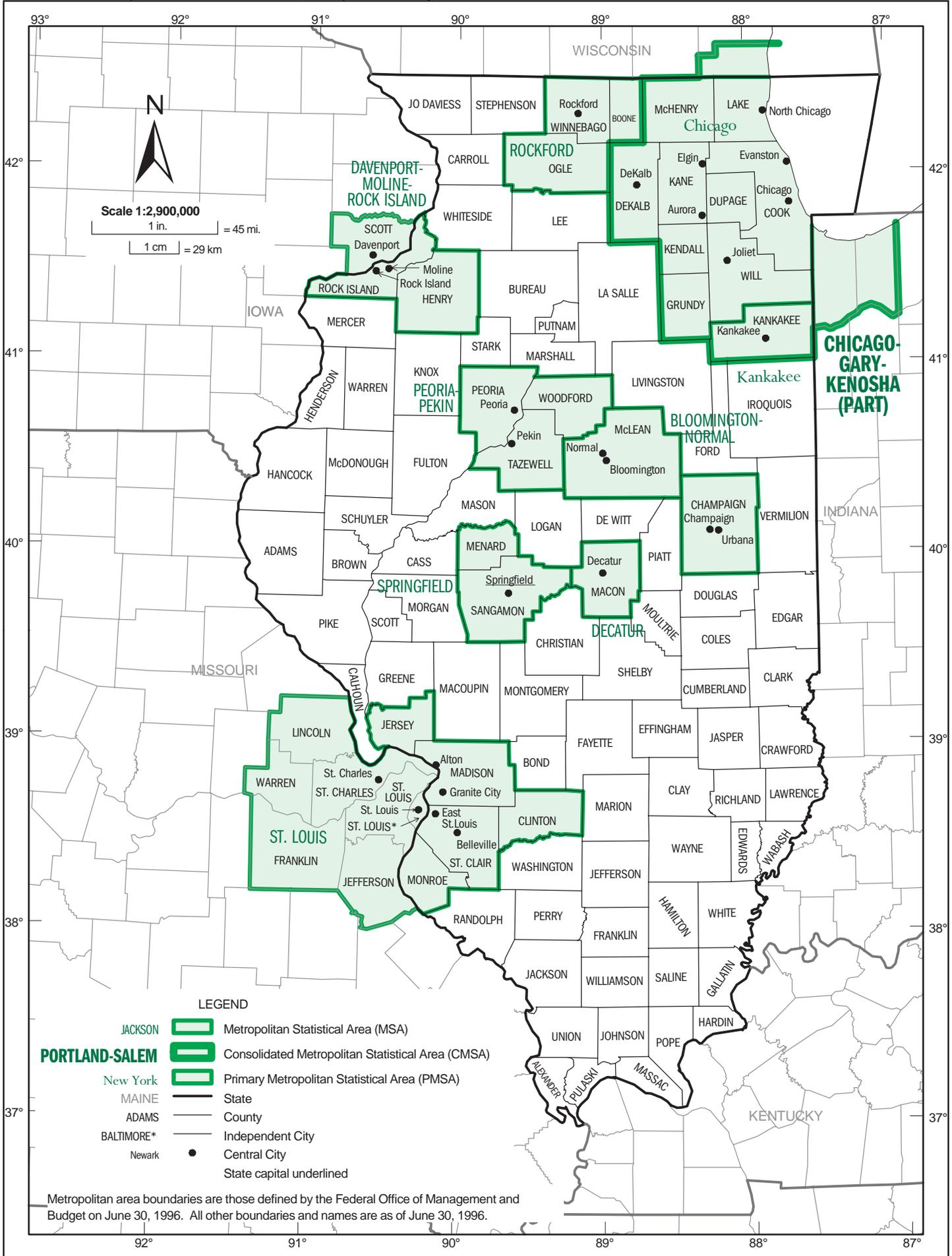
Scale 1:2,400,000

1 in. = 37 mi.
1 cm = 24 km

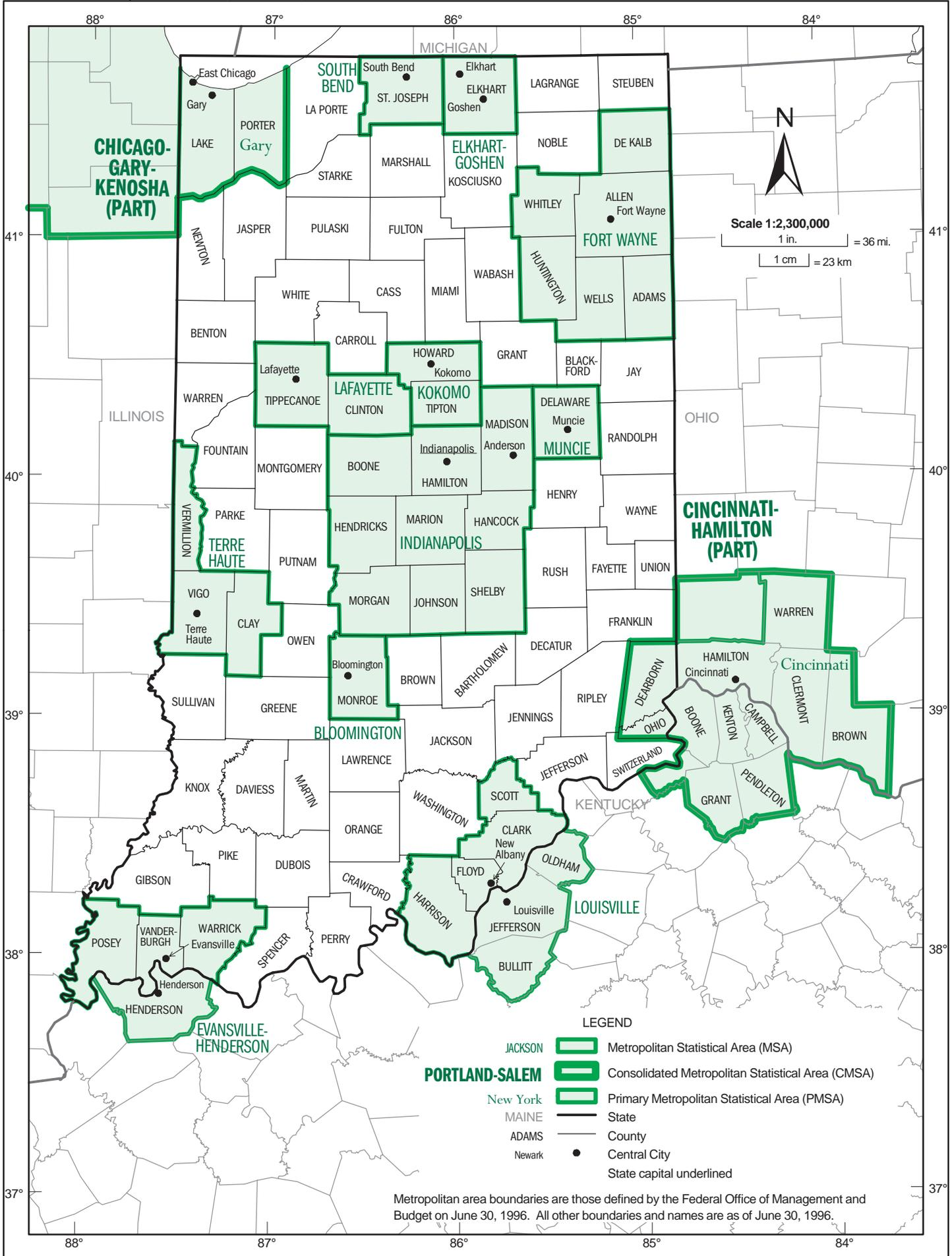
IDAHO – Metropolitan Areas, Counties, and Central Cities

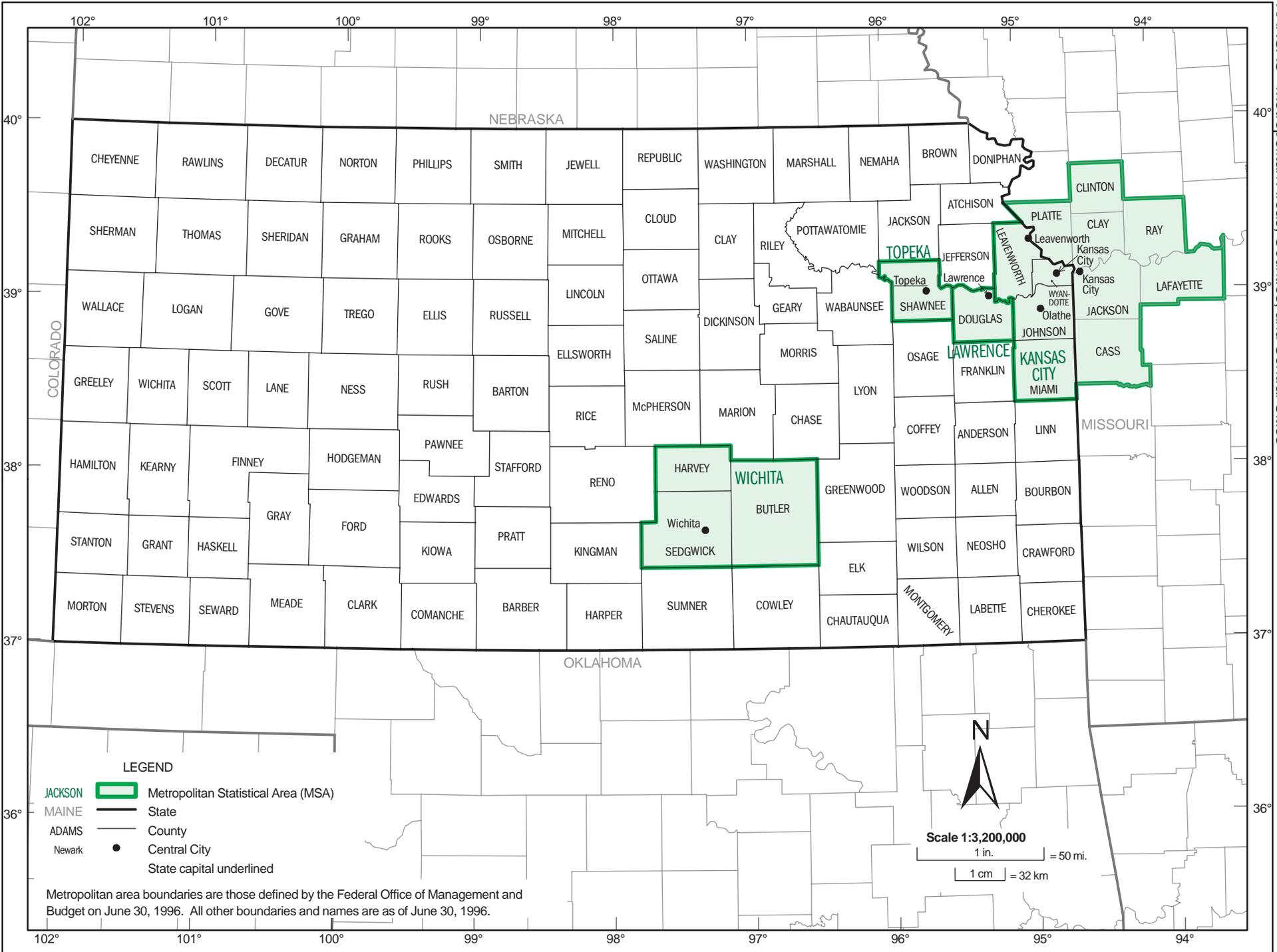


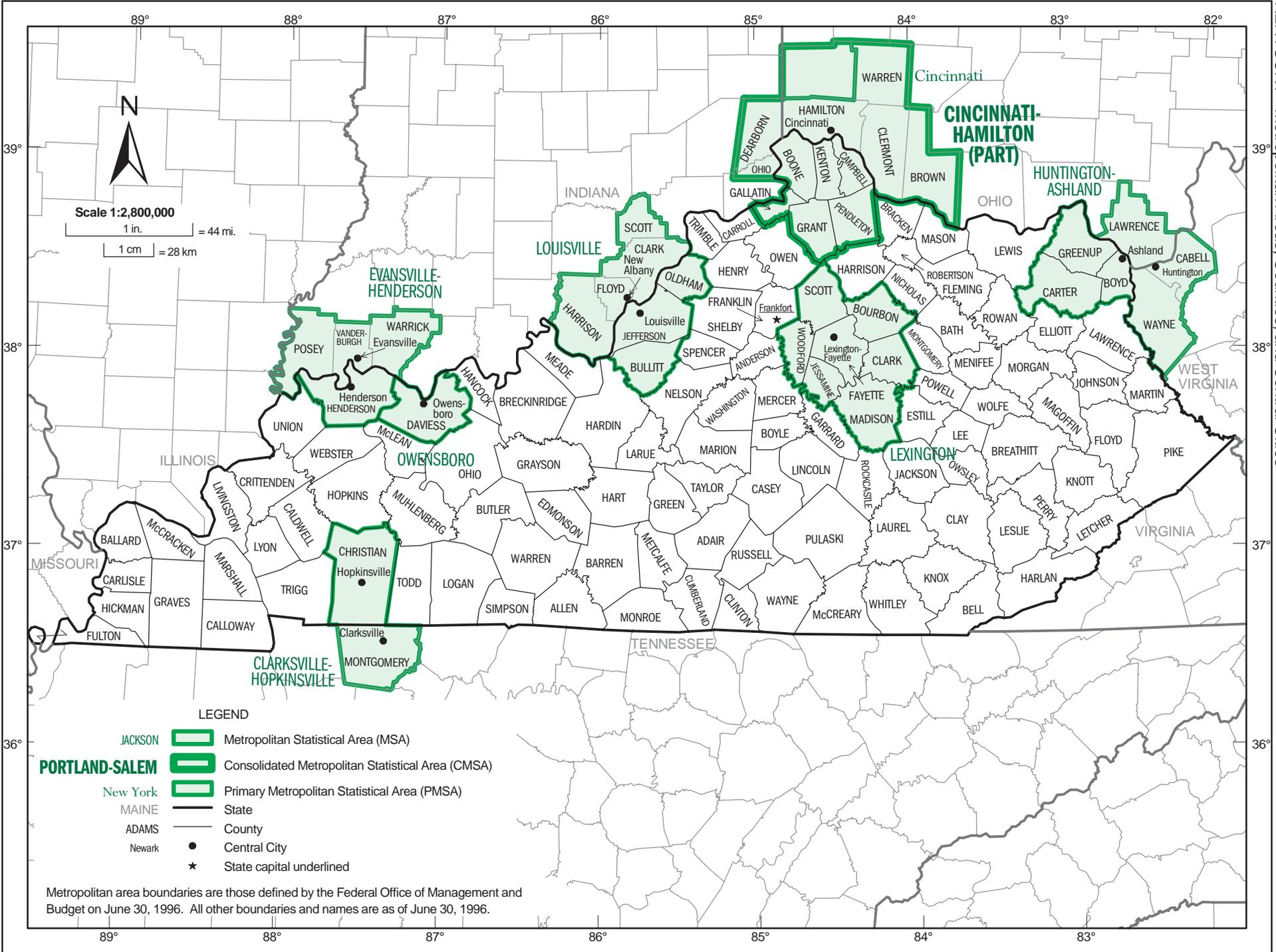
ILLINOIS –Metropolitan Areas, Counties, Independent City, and Central Cities

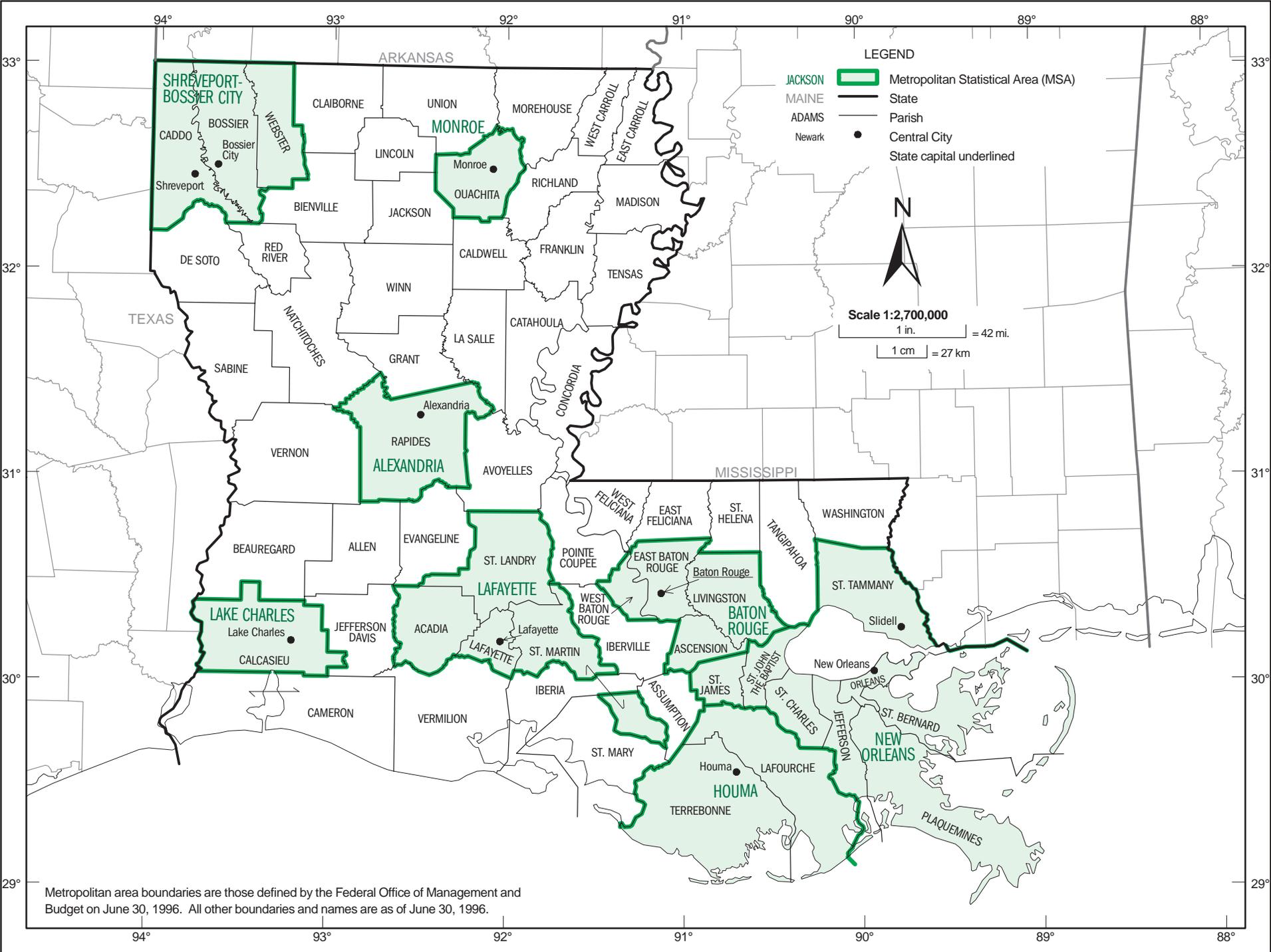


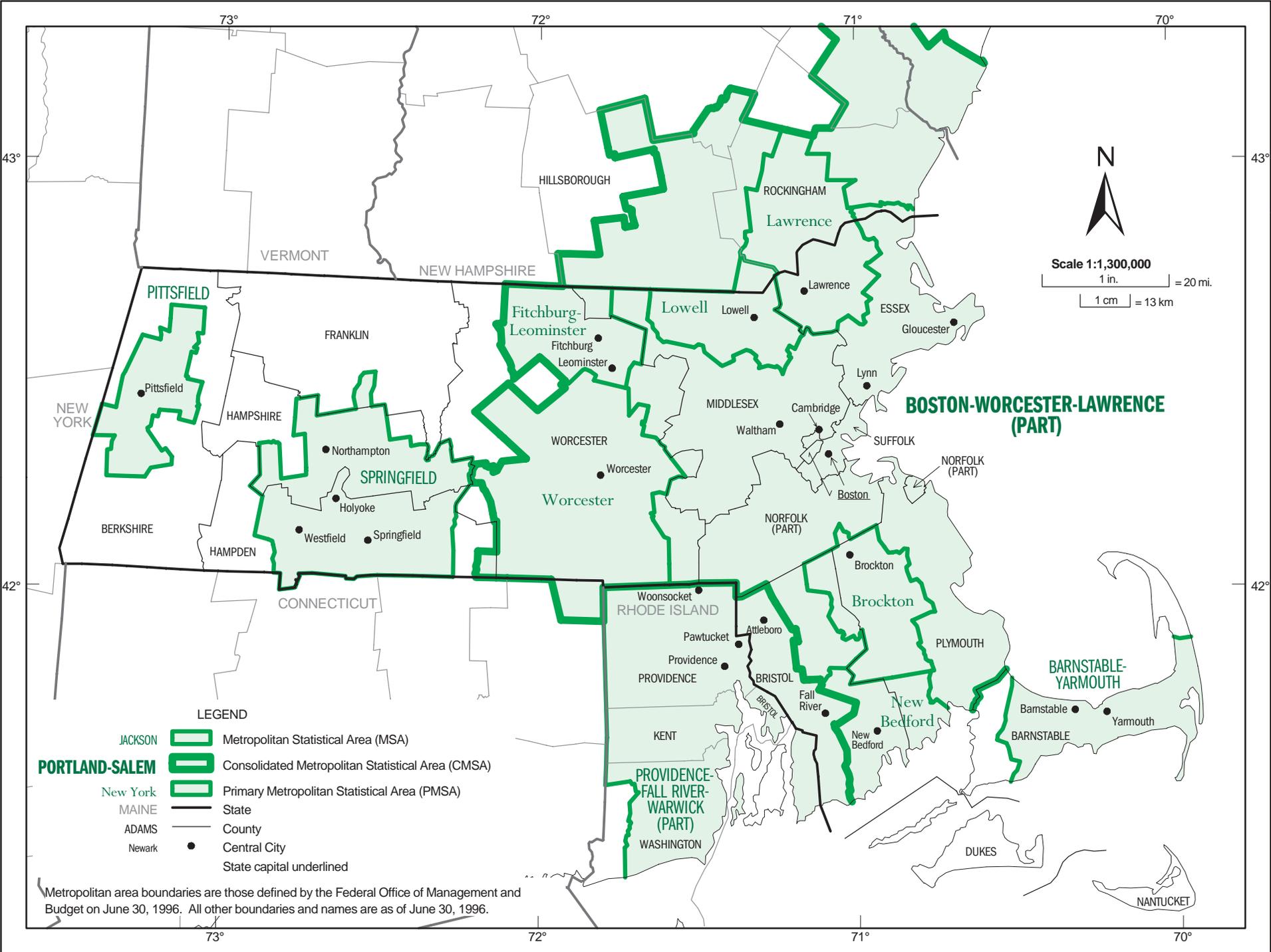
INDIANA – Metropolitan Areas, Counties, and Central Cities











Scale 1:1,300,000
 1 in. = 20 mi.
 1 cm = 13 km

73° 72° 71° 70°

43° 42°

VERMONT NEW HAMPSHIRE

HILLSBOROUGH ROCKINGHAM Lawrence

FRANKLIN Fitchburg-Leominster Lowell Lowell

NEW YORK HAMPSHIRE WORCESTER Middlesex Cambridge Lynn

Berkshire Westfield Springfield Holyoke Worcester Waltham Suffolk Boston

HAMPDEN HAMPSHIRE WORCESTER WORCESTER NORFOLK (PART) NORFOLK (PART)

CONNECTICUT Woonsocket Rhode Island Brockton Plymouth

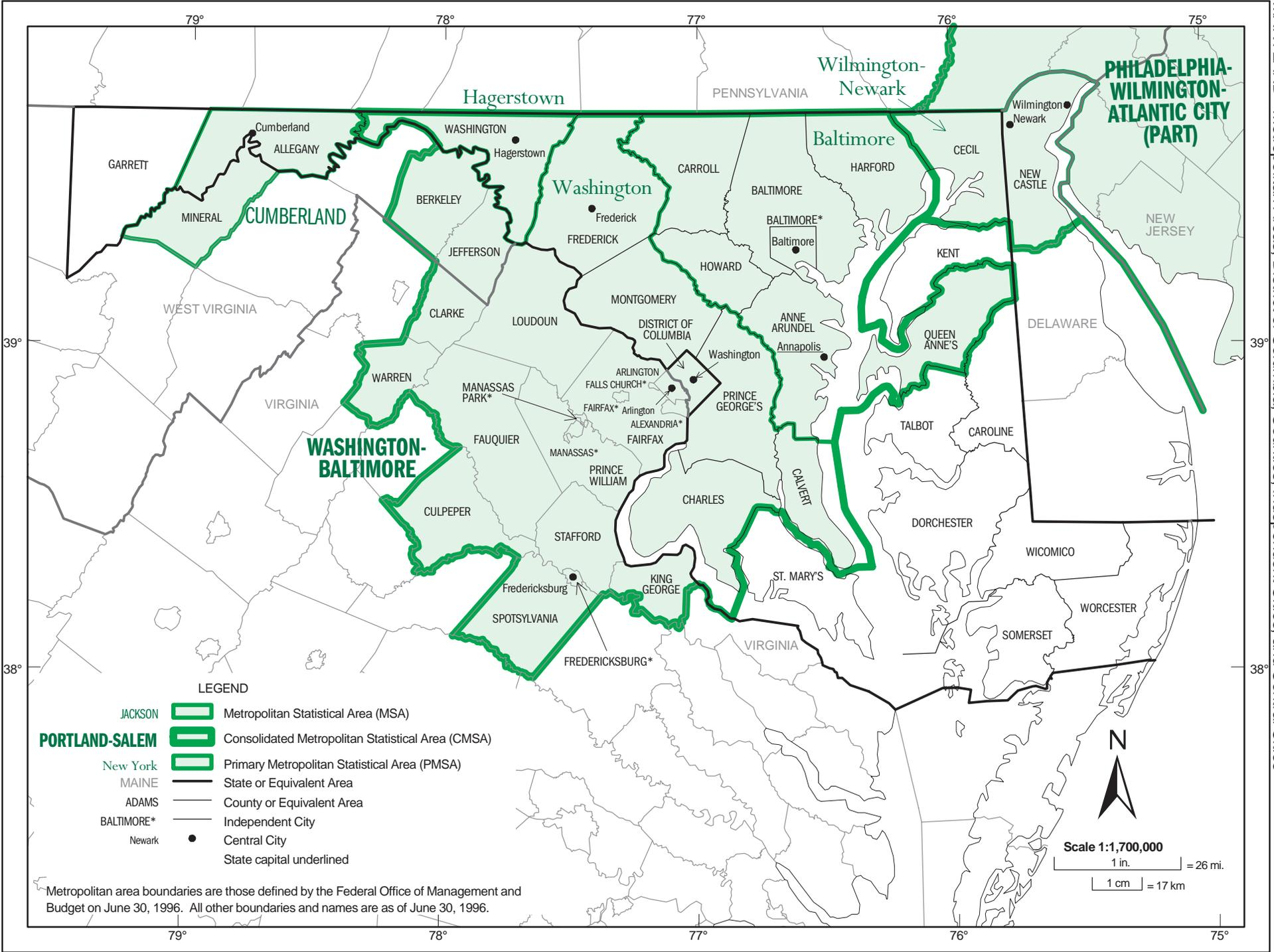
PROVIDENCE Pawtucket Attleboro Providence Providence Bristol Fall River New Bedford

KENT Providence-Fall River-Warwick (Part) New Bedford

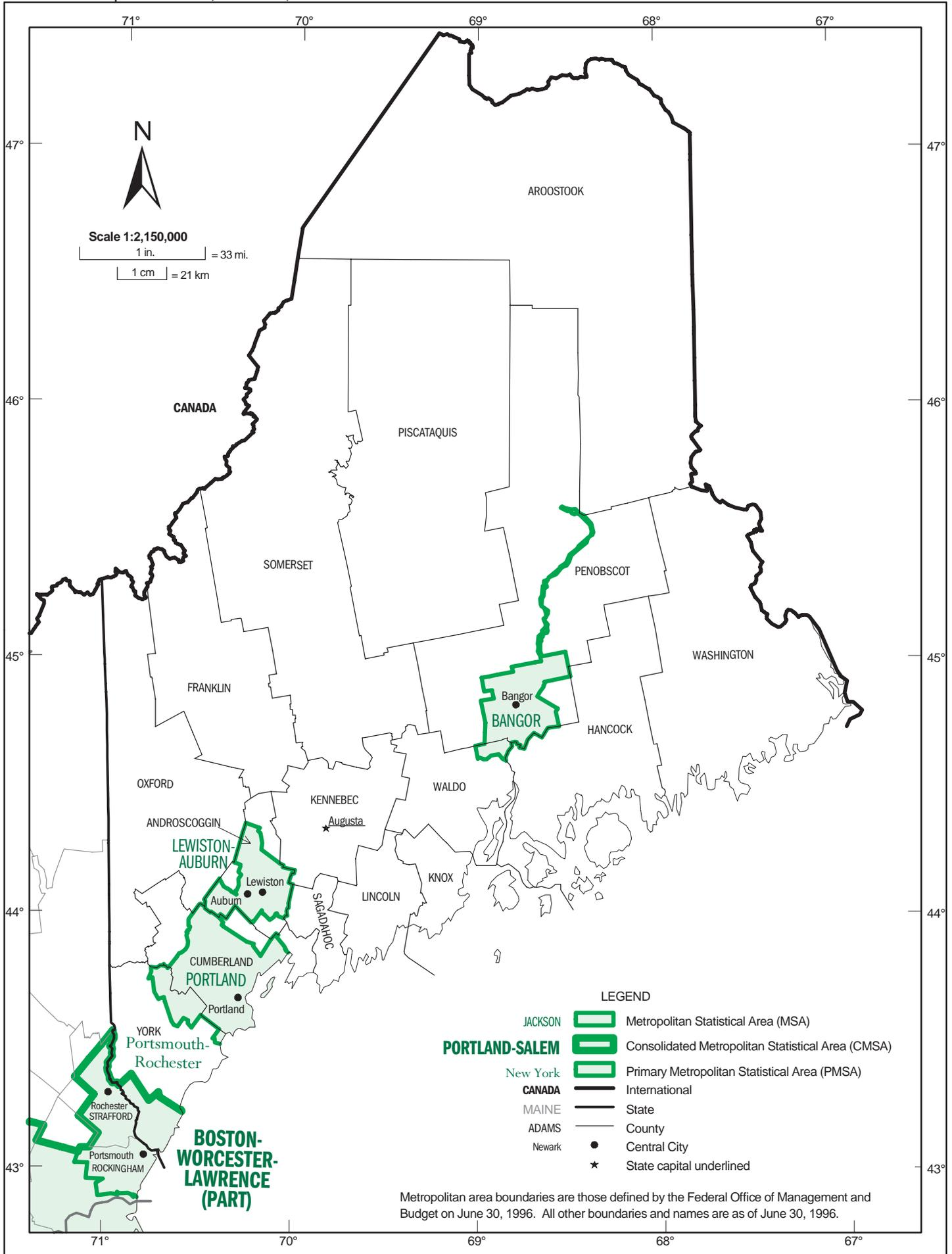
WASHINGTON Barnstable Yarmouth

DUKES BARNSTABLE-YARMOUTH

NANTUCKET

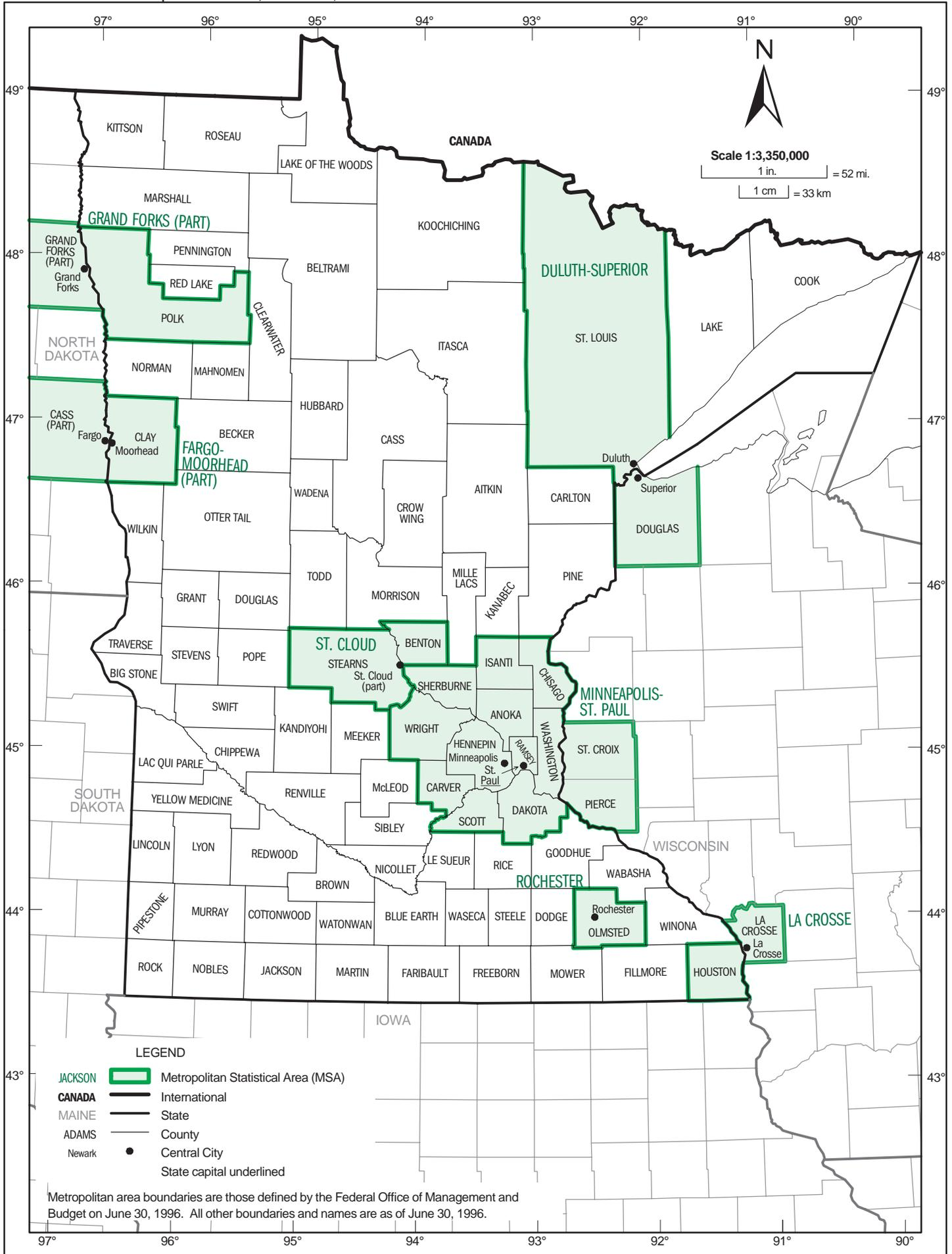


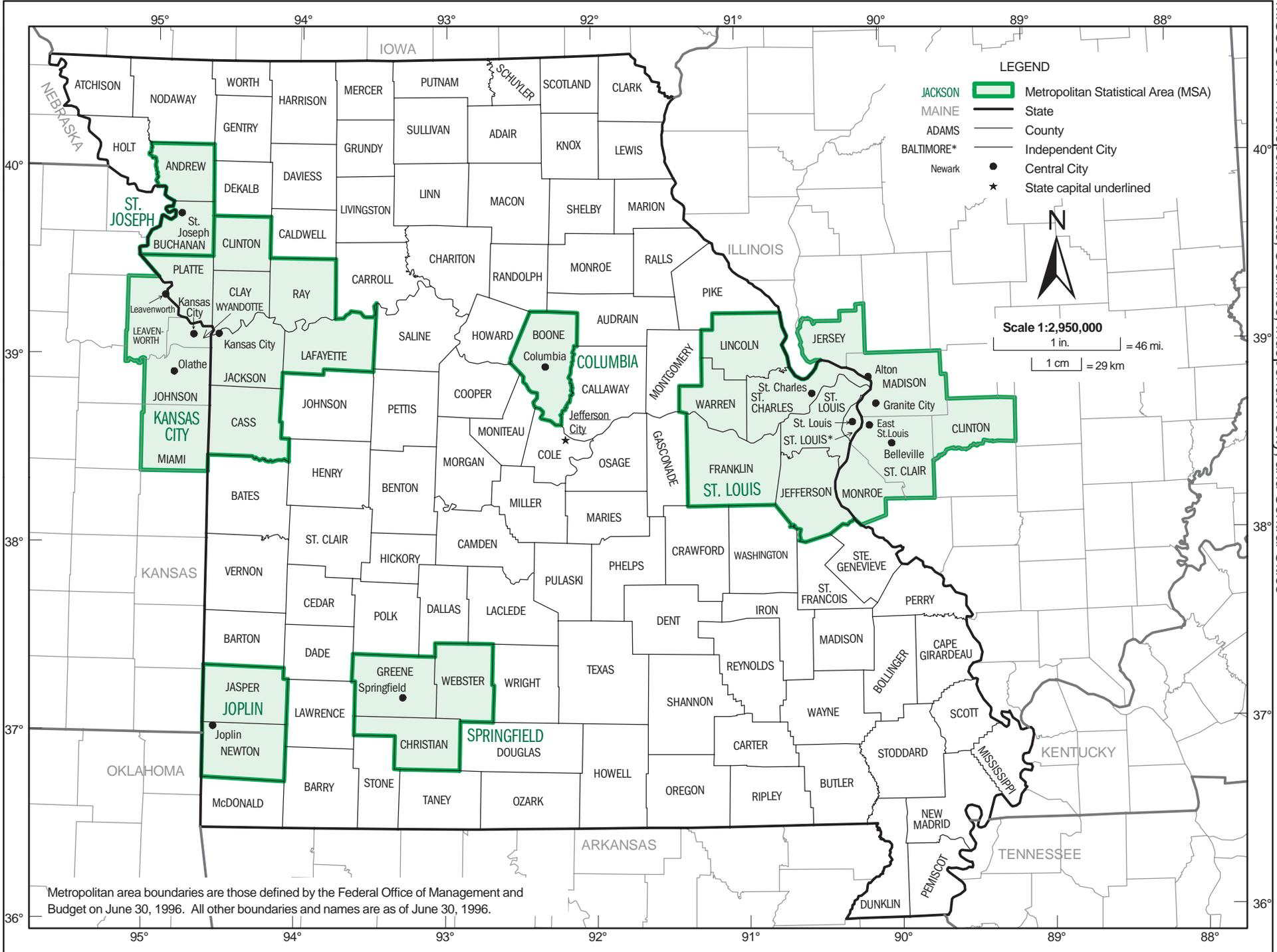
MAINE –Metropolitan Areas, Counties, and Central Cities



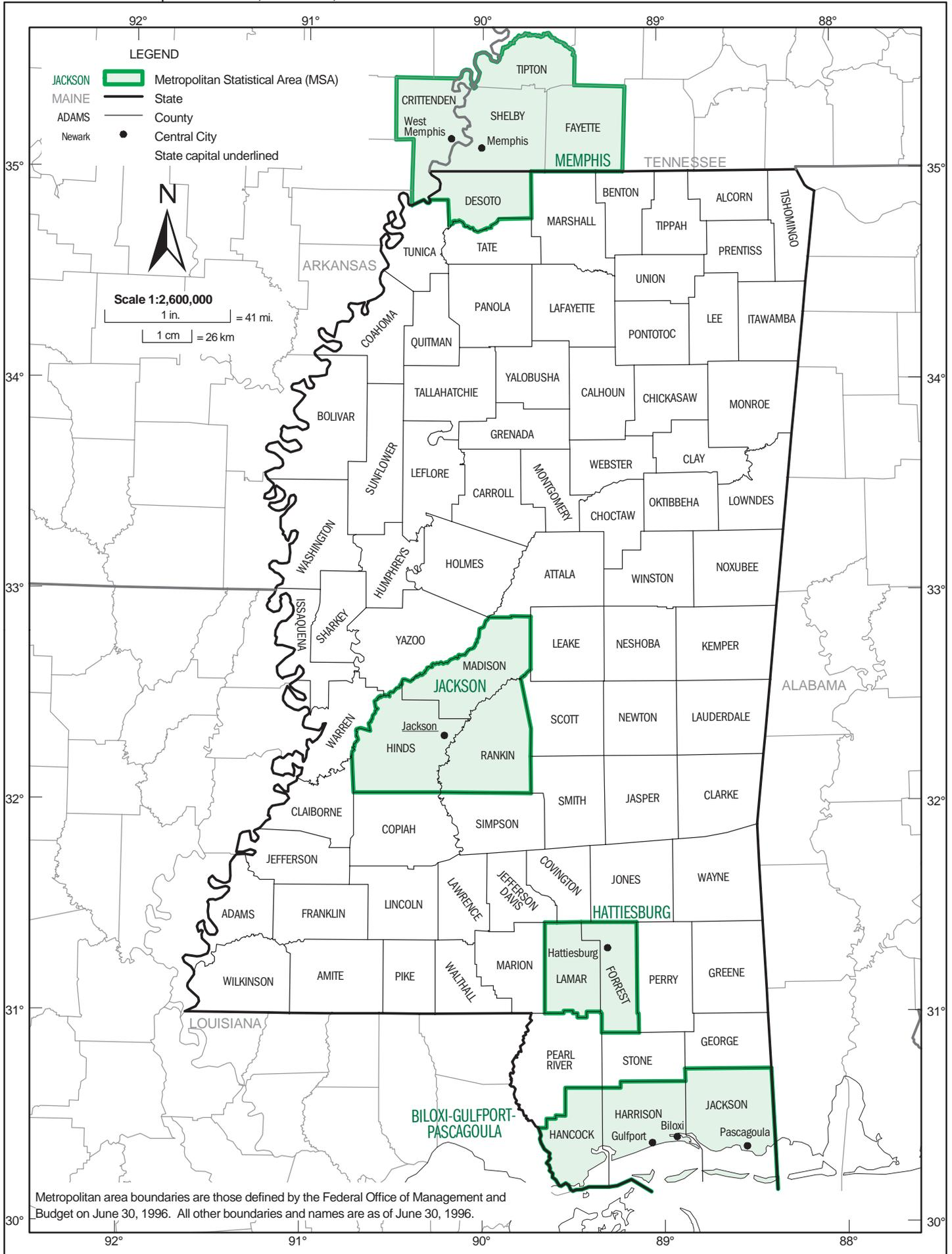
Metropolitan area boundaries are those defined by the Federal Office of Management and Budget on June 30, 1996. All other boundaries and names are as of June 30, 1996.

MINNESOTA – Metropolitan Areas, Counties, and Central Cities

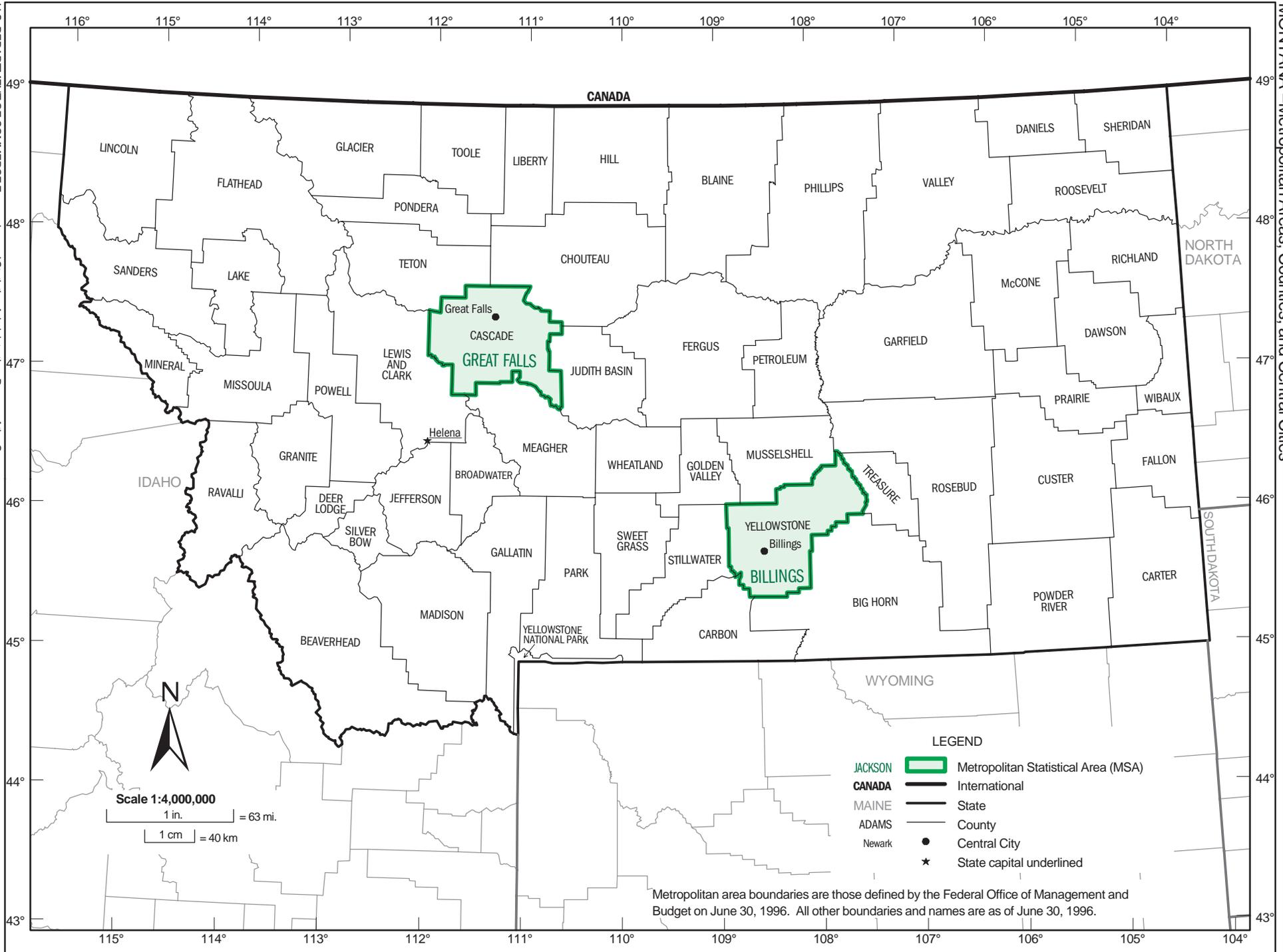




MISSISSIPPI –Metropolitan Areas, Counties, and Central Cities



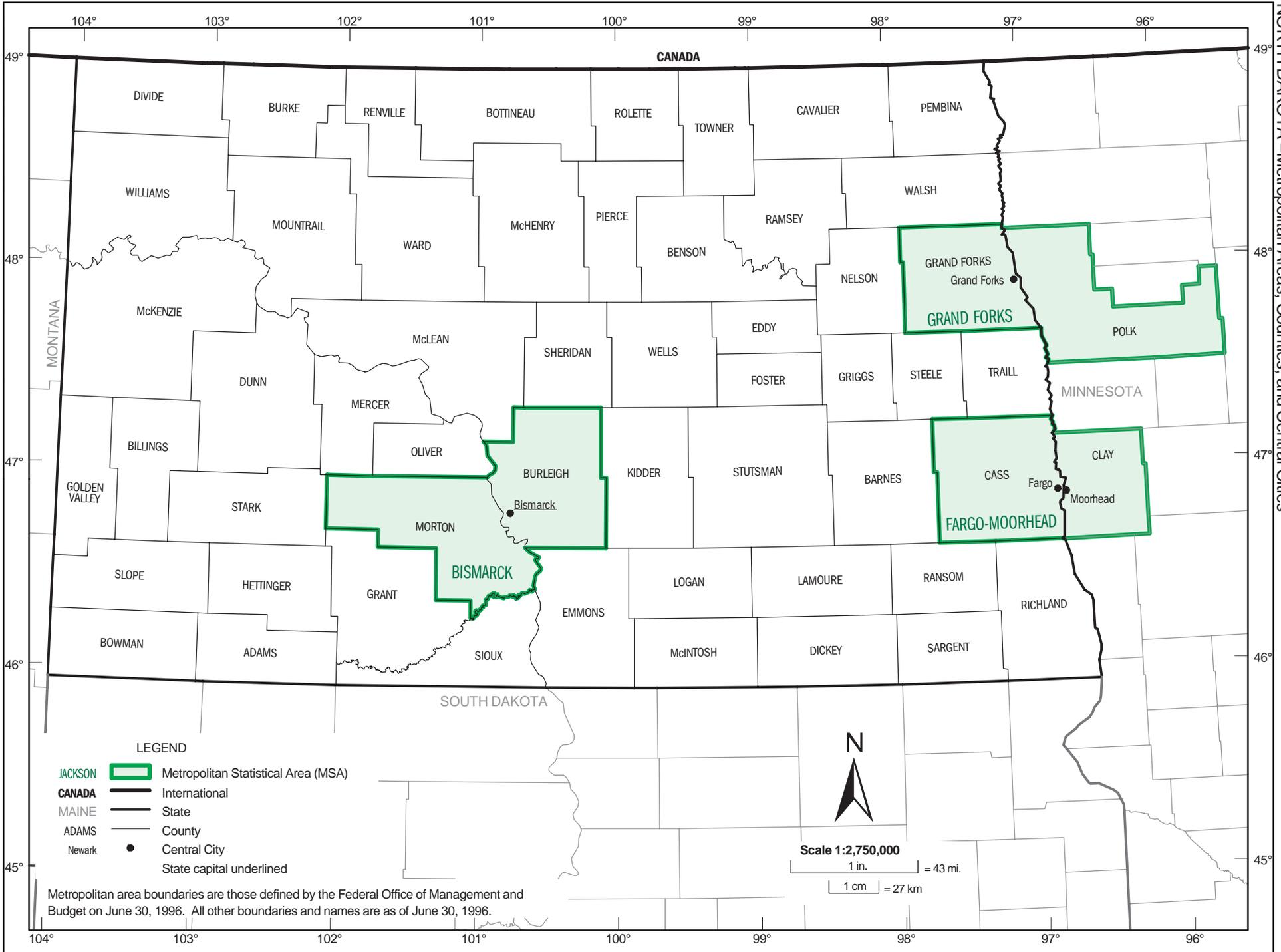
Metropolitan area boundaries are those defined by the Federal Office of Management and Budget on June 30, 1996. All other boundaries and names are as of June 30, 1996.



LEGEND

- JACKSON Metropolitan Statistical Area (MSA)
- CANADA International
- MAINE State
- ADAMS County
- Newark Central City
- State capital underlined

Metropolitan area boundaries are those defined by the Federal Office of Management and Budget on June 30, 1996. All other boundaries and names are as of June 30, 1996.

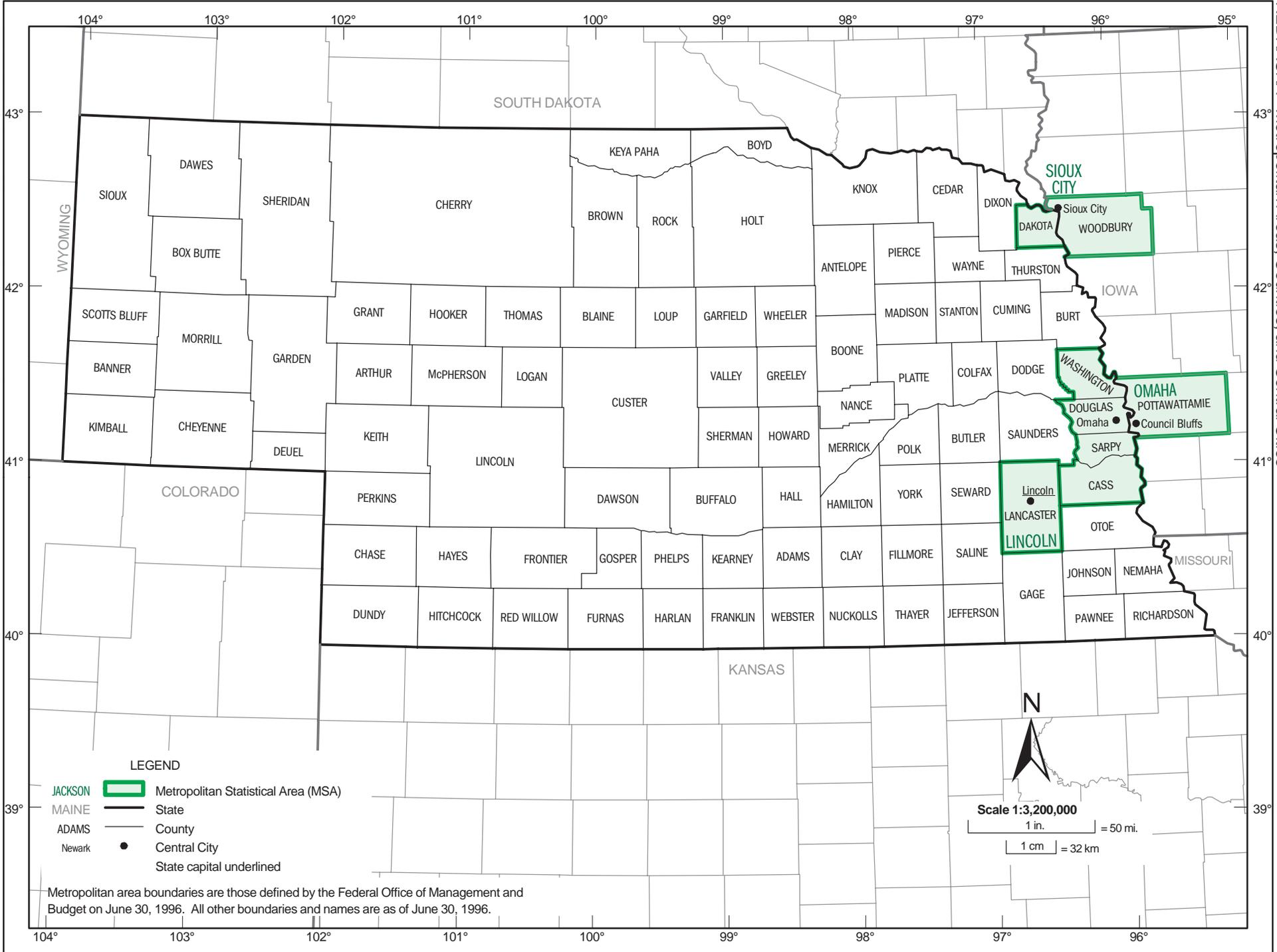


LEGEND

- JACKSON Metropolitan Statistical Area (MSA)
- CANADA International
- MAINE State
- ADAMS County
- Newark Central City
- State capital

Metropolitan area boundaries are those defined by the Federal Office of Management and Budget on June 30, 1996. All other boundaries and names are as of June 30, 1996.

Scale 1:2,750,000
1 in. = 43 mi.
1 cm = 27 km



LEGEND

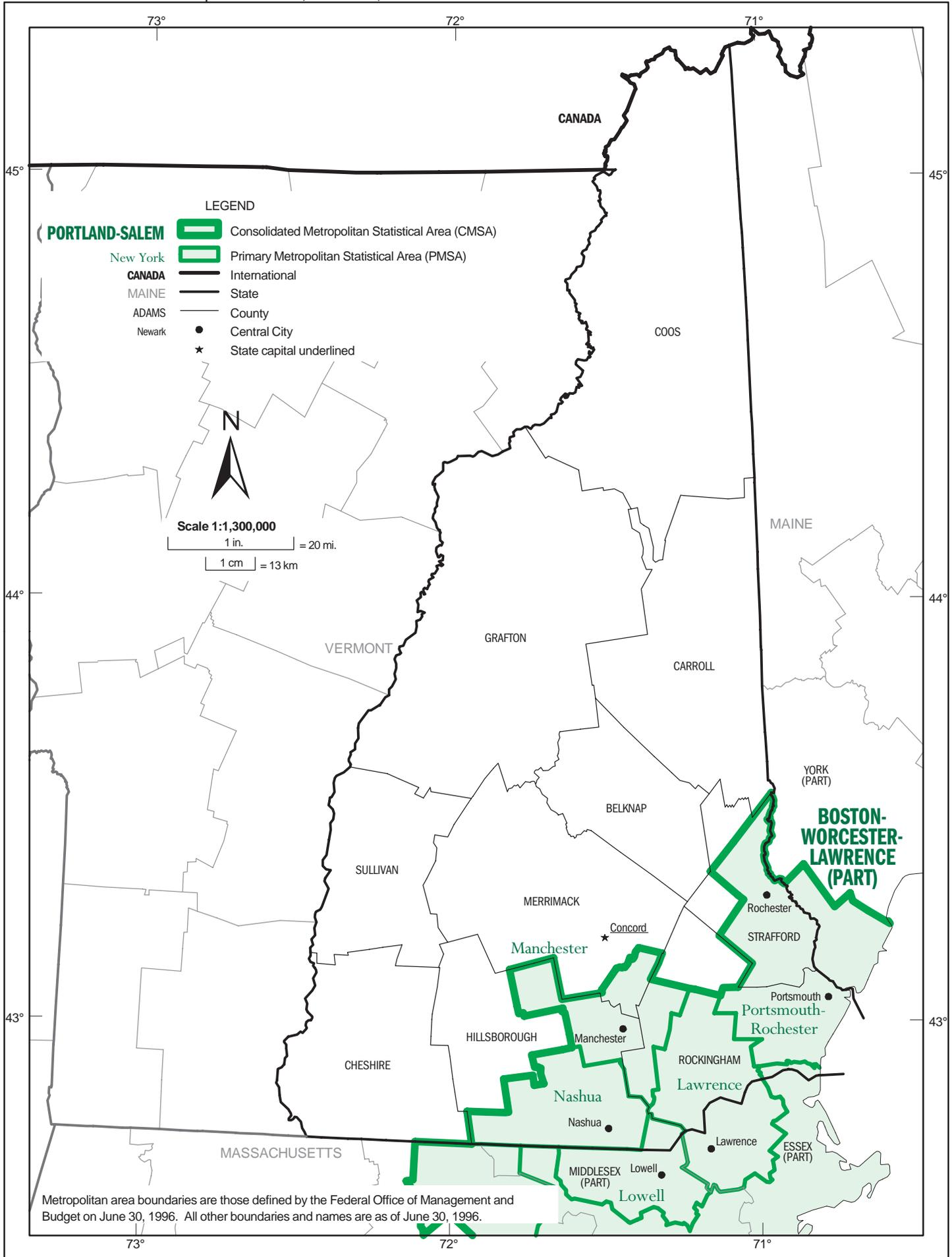
- JACKSON Metropolitan Statistical Area (MSA)
- MAINE State
- ADAMS County
- Newark Central City
- Newark State capital underlined

Metropolitan area boundaries are those defined by the Federal Office of Management and Budget on June 30, 1996. All other boundaries and names are as of June 30, 1996.

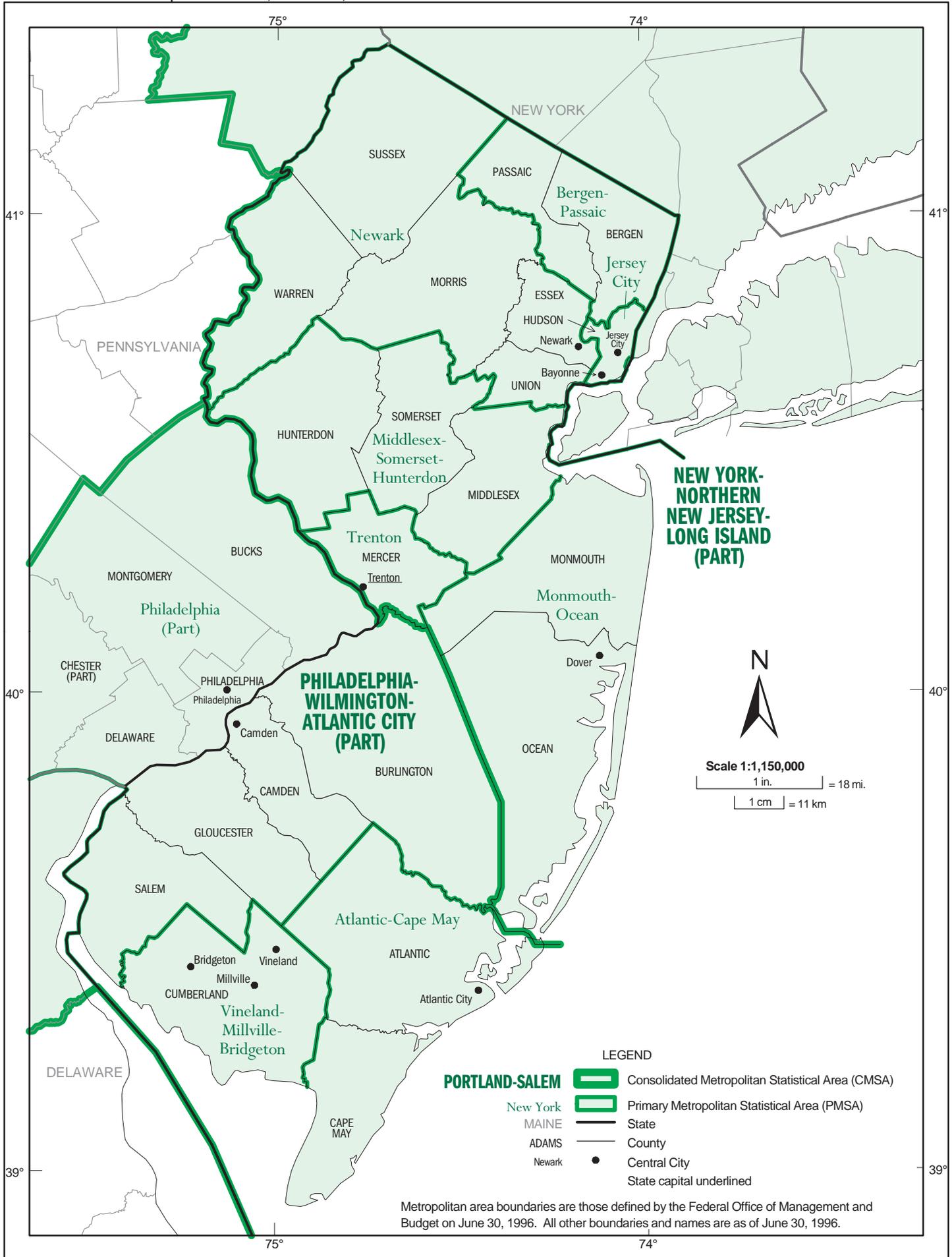


Scale 1:3,200,000
 1 in. = 50 mi.
 1 cm = 32 km

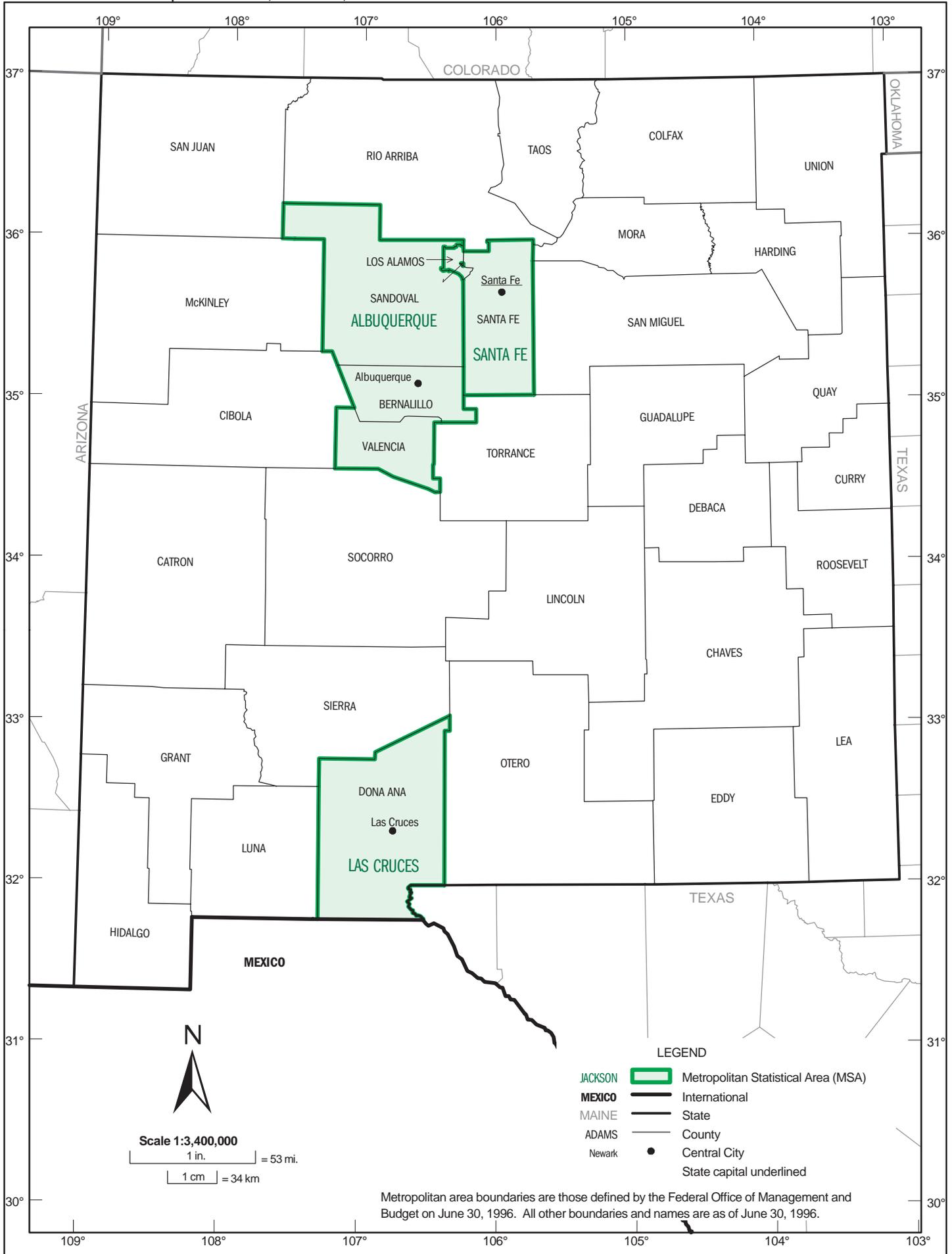
NEW HAMPSHIRE –Metropolitan Areas, Counties, and Central Cities



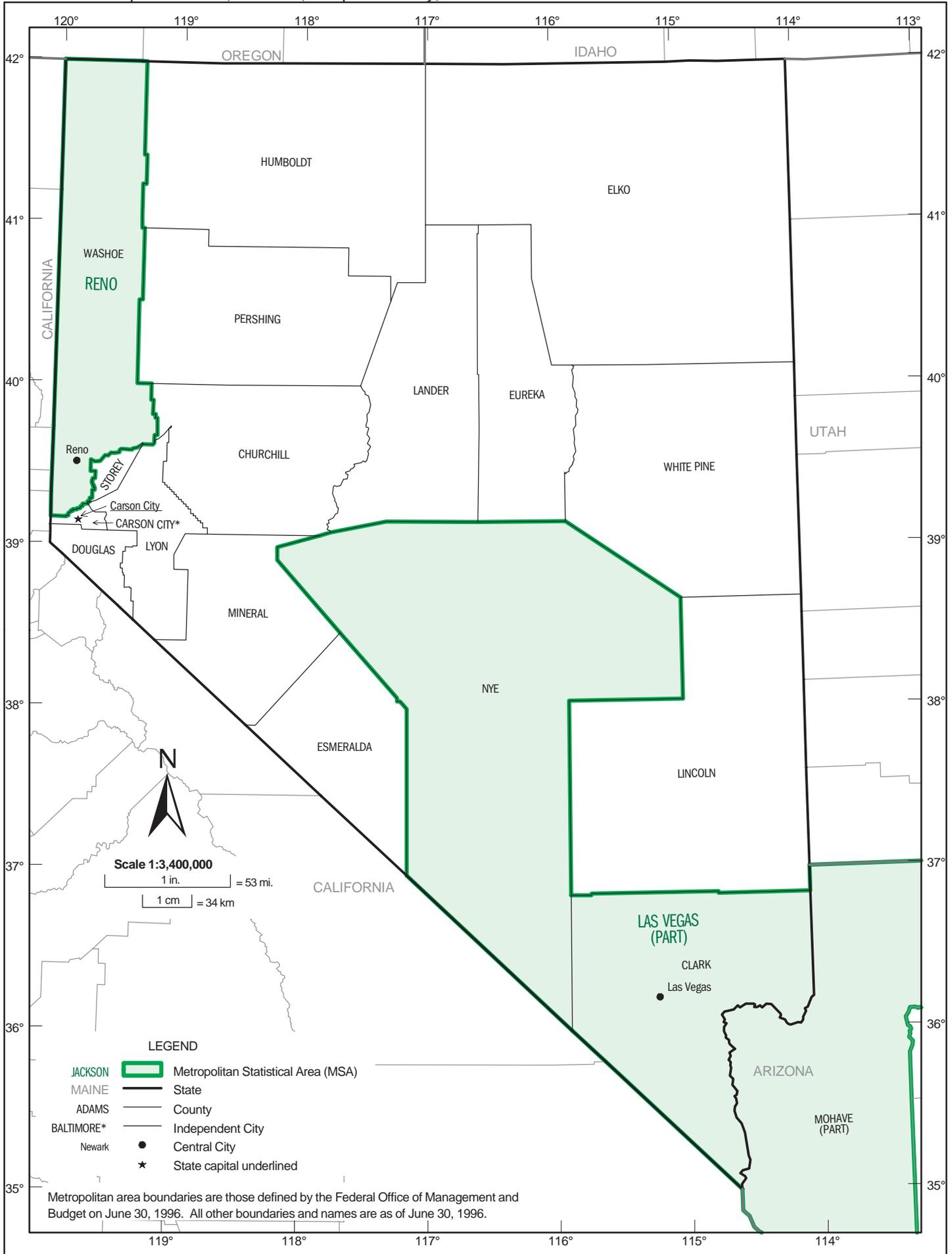
NEW JERSEY –Metropolitan Areas, Counties, and Central Cities

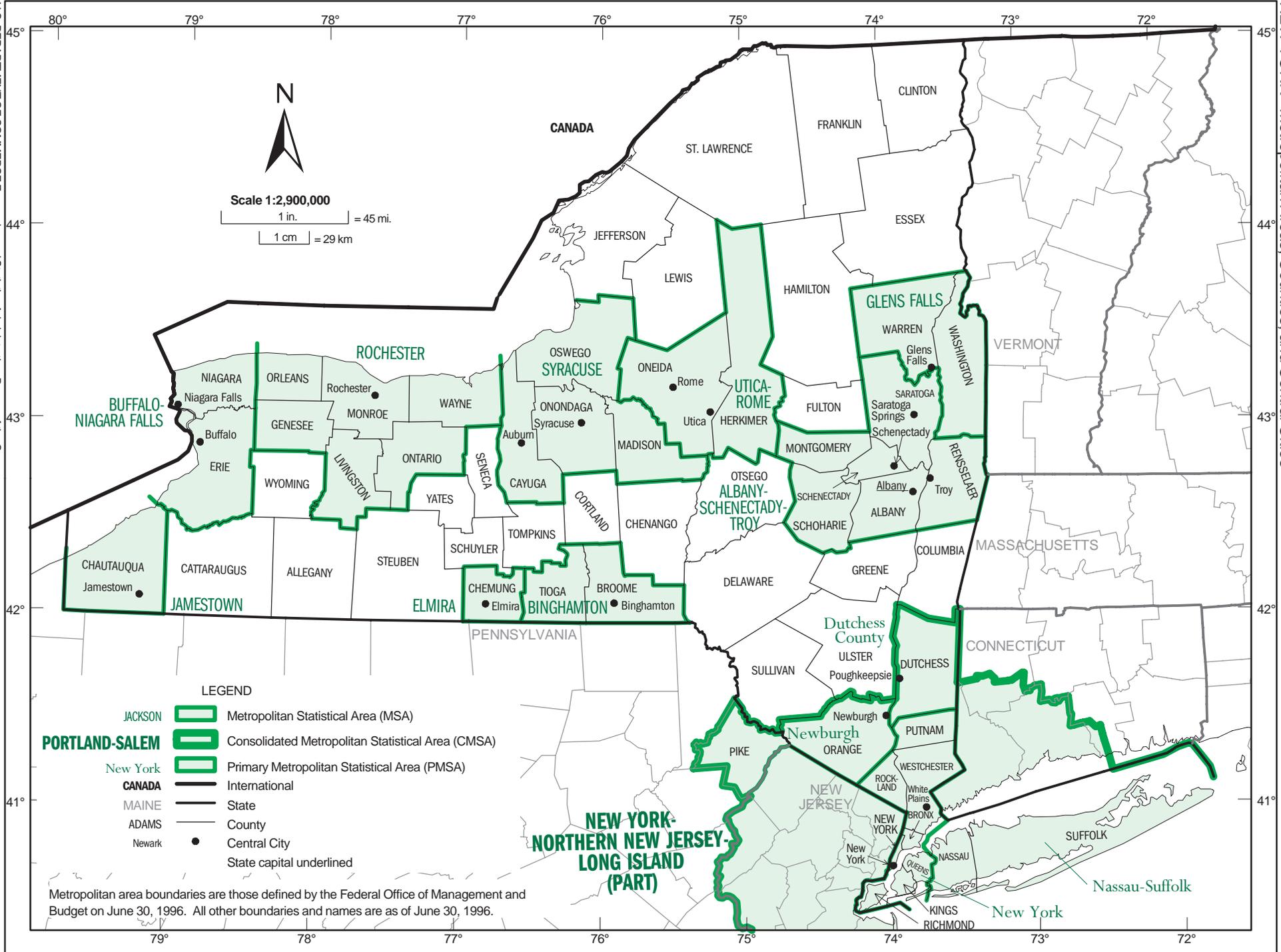


NEW MEXICO –Metropolitan Areas, Counties, and Central Cities

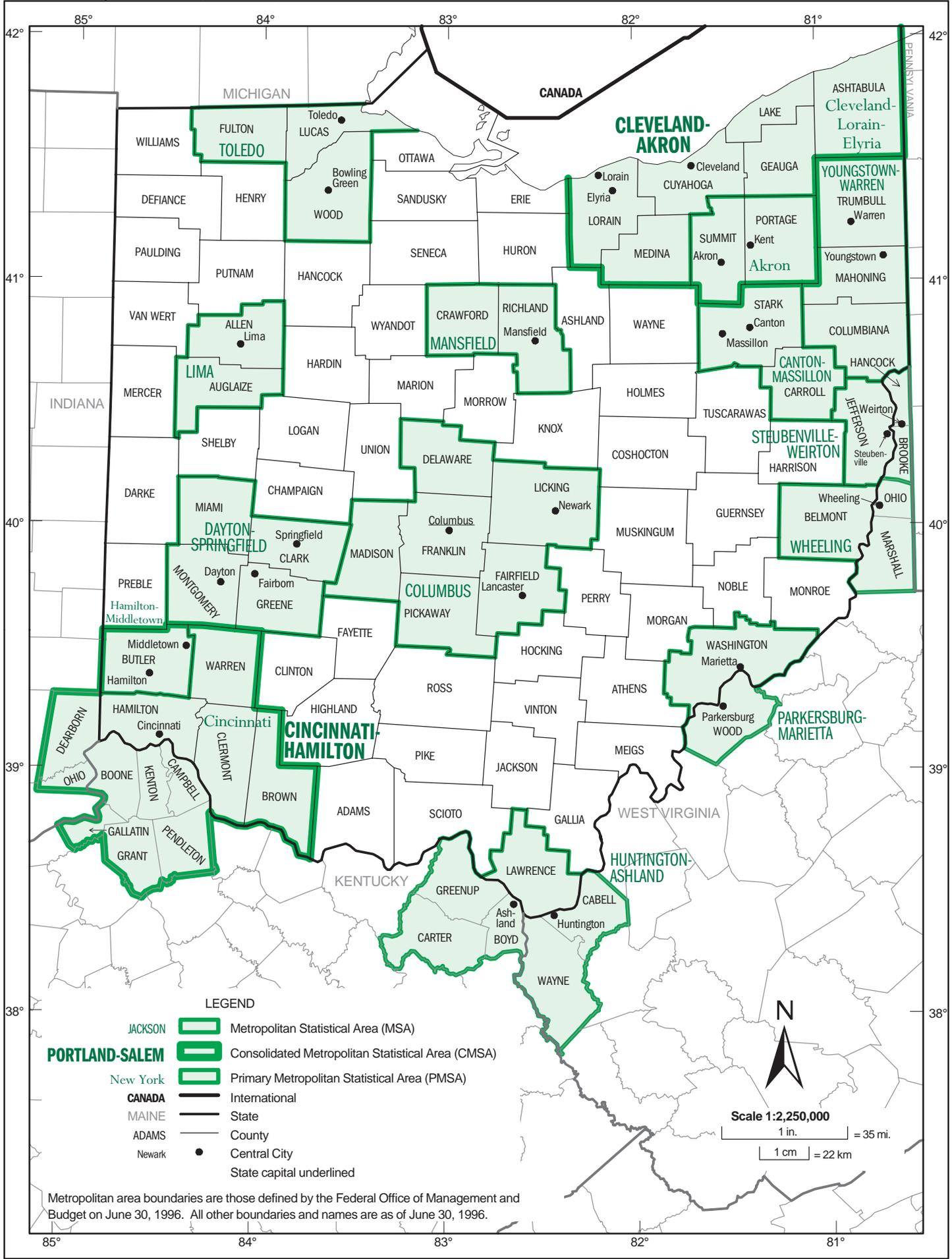


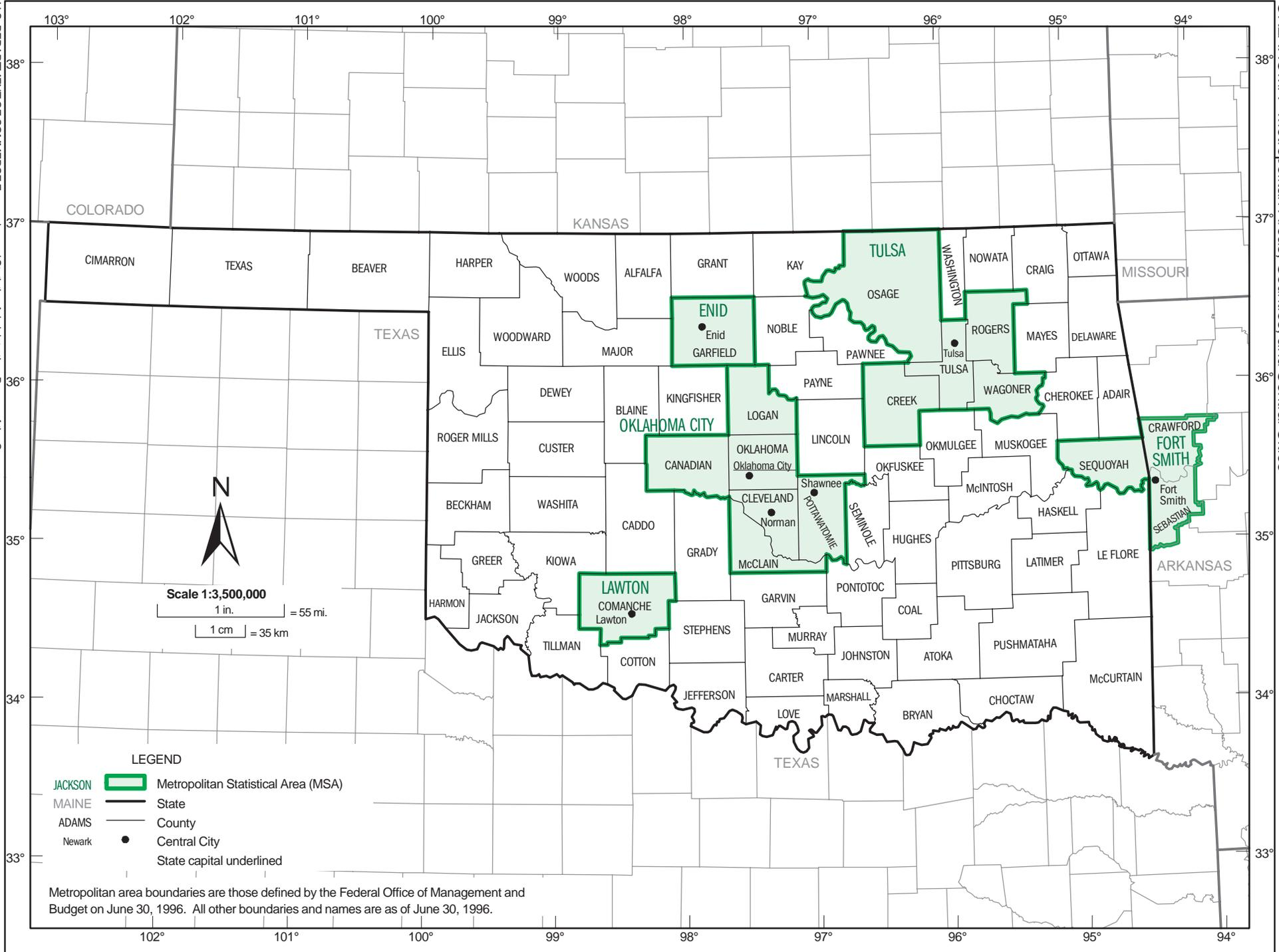
NEVADA –Metropolitan Areas, Counties, Independent City, and Central Cities





OHIO – Metropolitan Areas, Counties, and Central Cities





Scale 1:3,500,000
 1 in. = 55 mi.
 1 cm = 35 km

LEGEND

JACKSON Metropolitan Statistical Area (MSA)

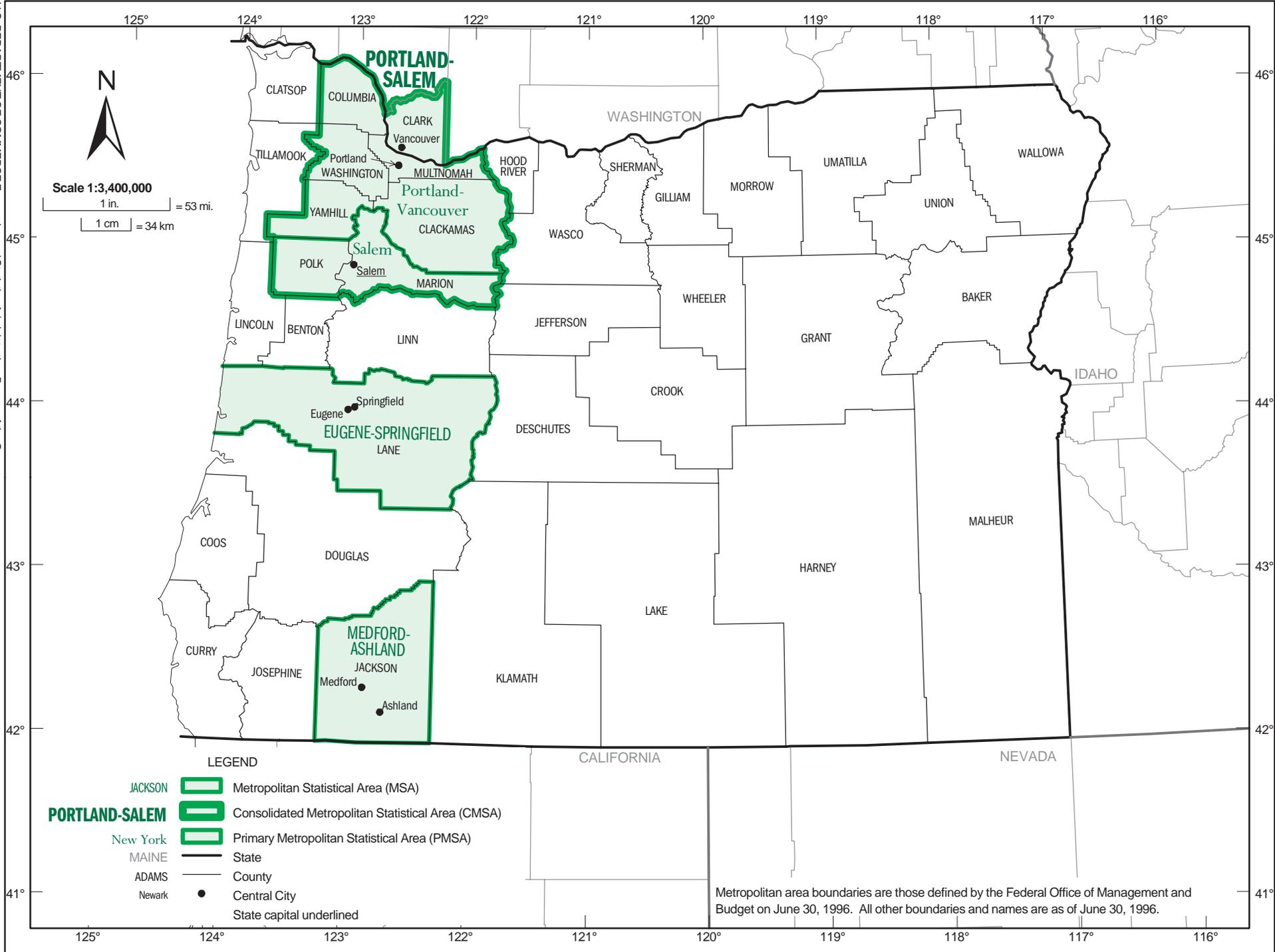
MAINE State

ADAMS County

Newark Central City

 State capital underlined

Metropolitan area boundaries are those defined by the Federal Office of Management and Budget on June 30, 1996. All other boundaries and names are as of June 30, 1996.

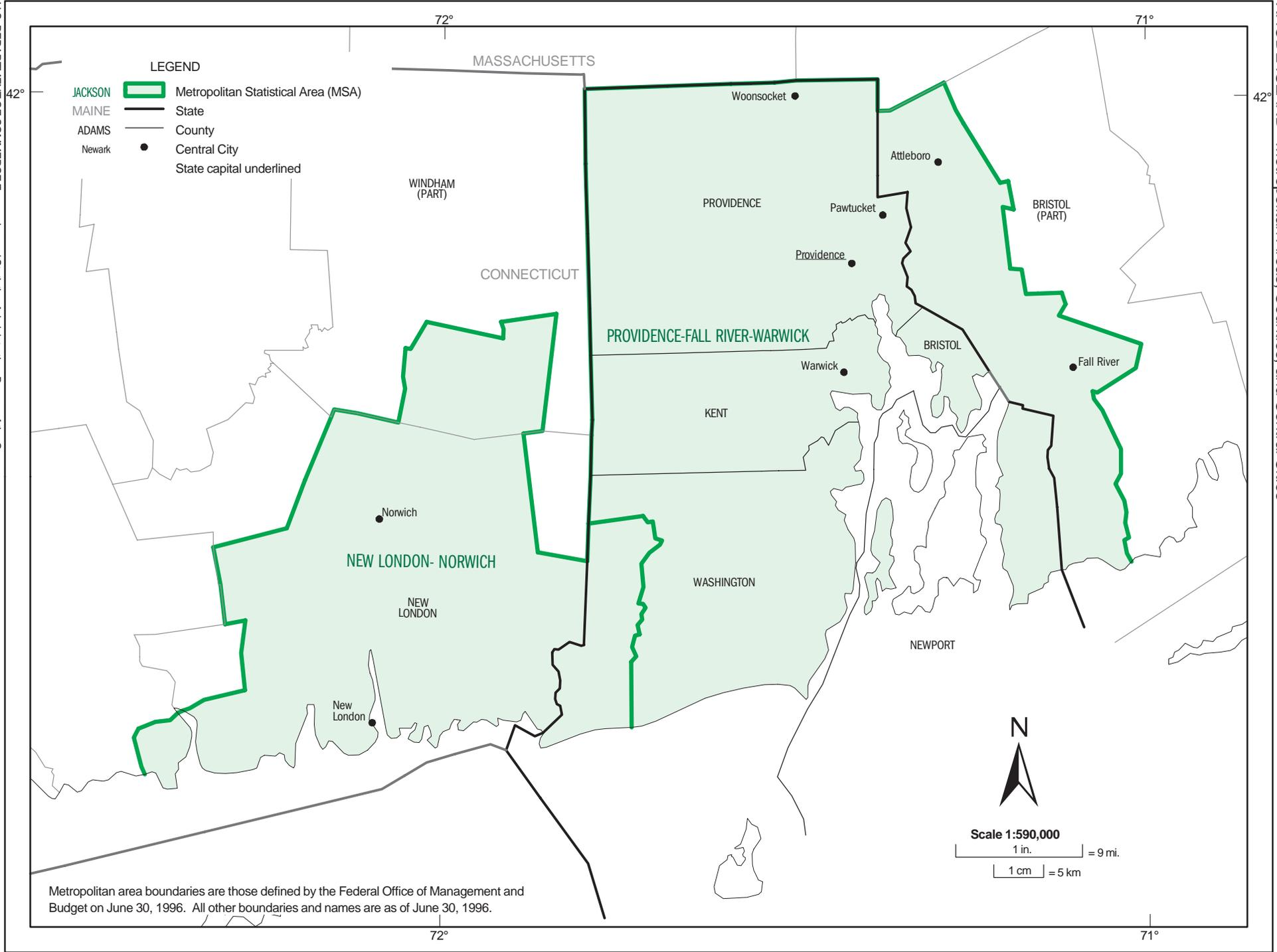


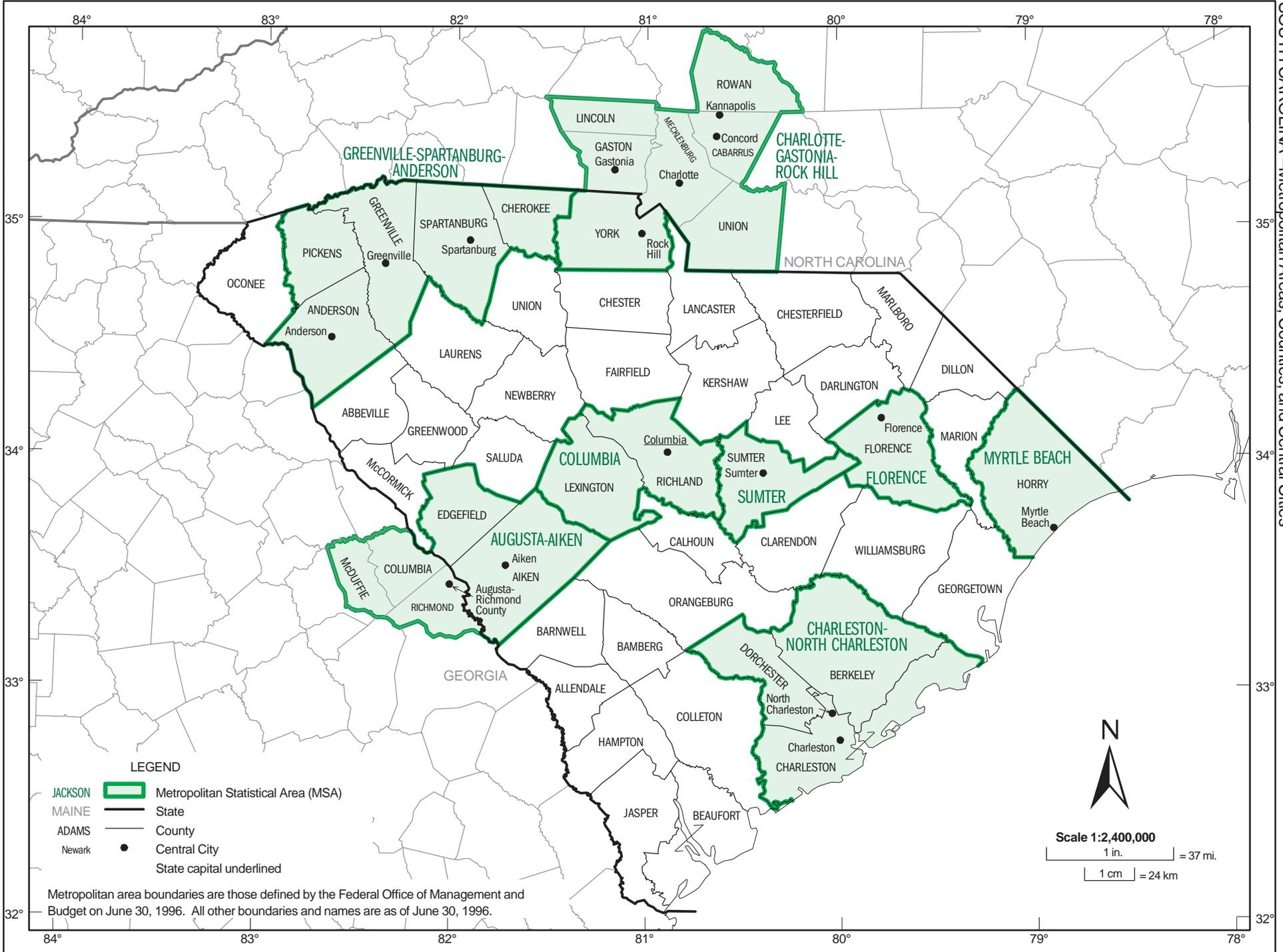
Scale 1:3,400,000
 1 in. = 53 mi.
 1 cm = 34 km

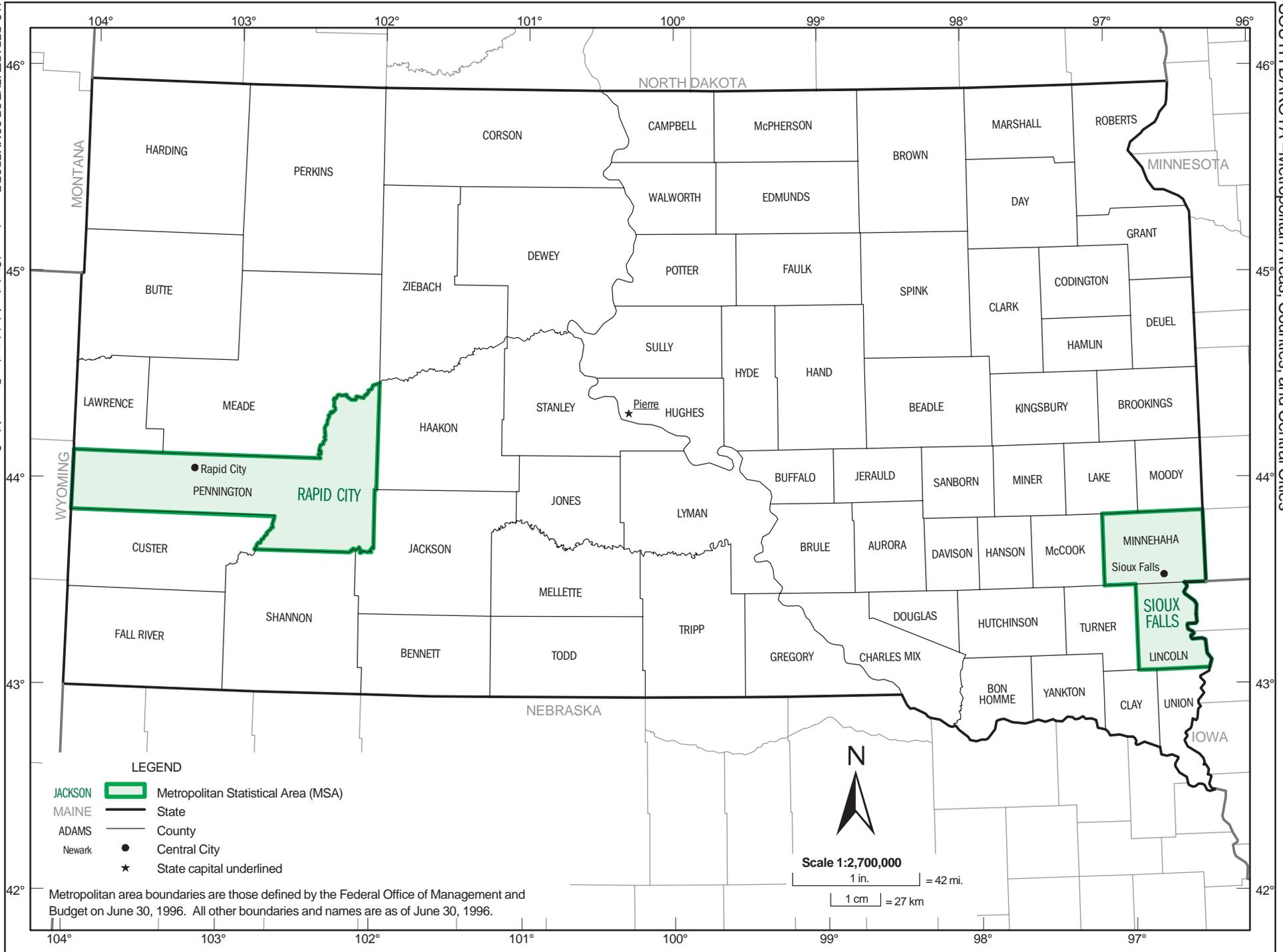
LEGEND

- JACKSON Metropolitan Statistical Area (MSA)
- PORTLAND-SALEM** Consolidated Metropolitan Statistical Area (CMSA)
- New York Primary Metropolitan Statistical Area (PMSA)
- MAINE State
- ADAMS County
- Newark Central City
- State capital underlined

Metropolitan area boundaries are those defined by the Federal Office of Management and Budget on June 30, 1996. All other boundaries and names are as of June 30, 1996.





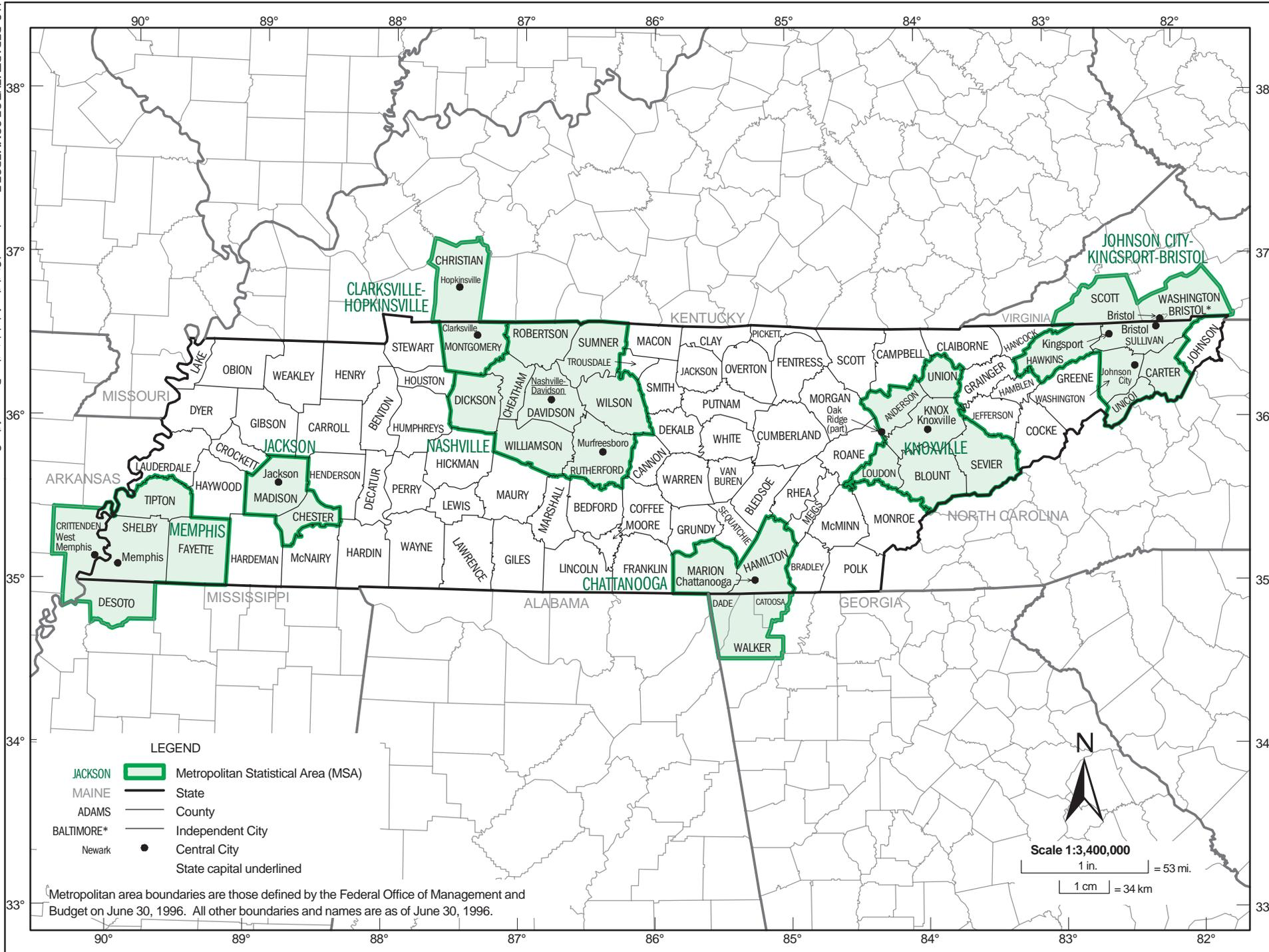


LEGEND

- JACKSON Metropolitan Statistical Area (MSA)
- MAINE State
- ADAMS County
- Newark Central City
- ★ State capital underlined

Metropolitan area boundaries are those defined by the Federal Office of Management and Budget on June 30, 1996. All other boundaries and names are as of June 30, 1996.

Scale 1:2,700,000
1 in. = 42 mi.
1 cm = 27 km



LEGEND

- JACKSON Metropolitan Statistical Area (MSA)
- MAINE State
- ADAMS County
- BALTIMORE* Independent City
- Newark Central City
- State capital underlined

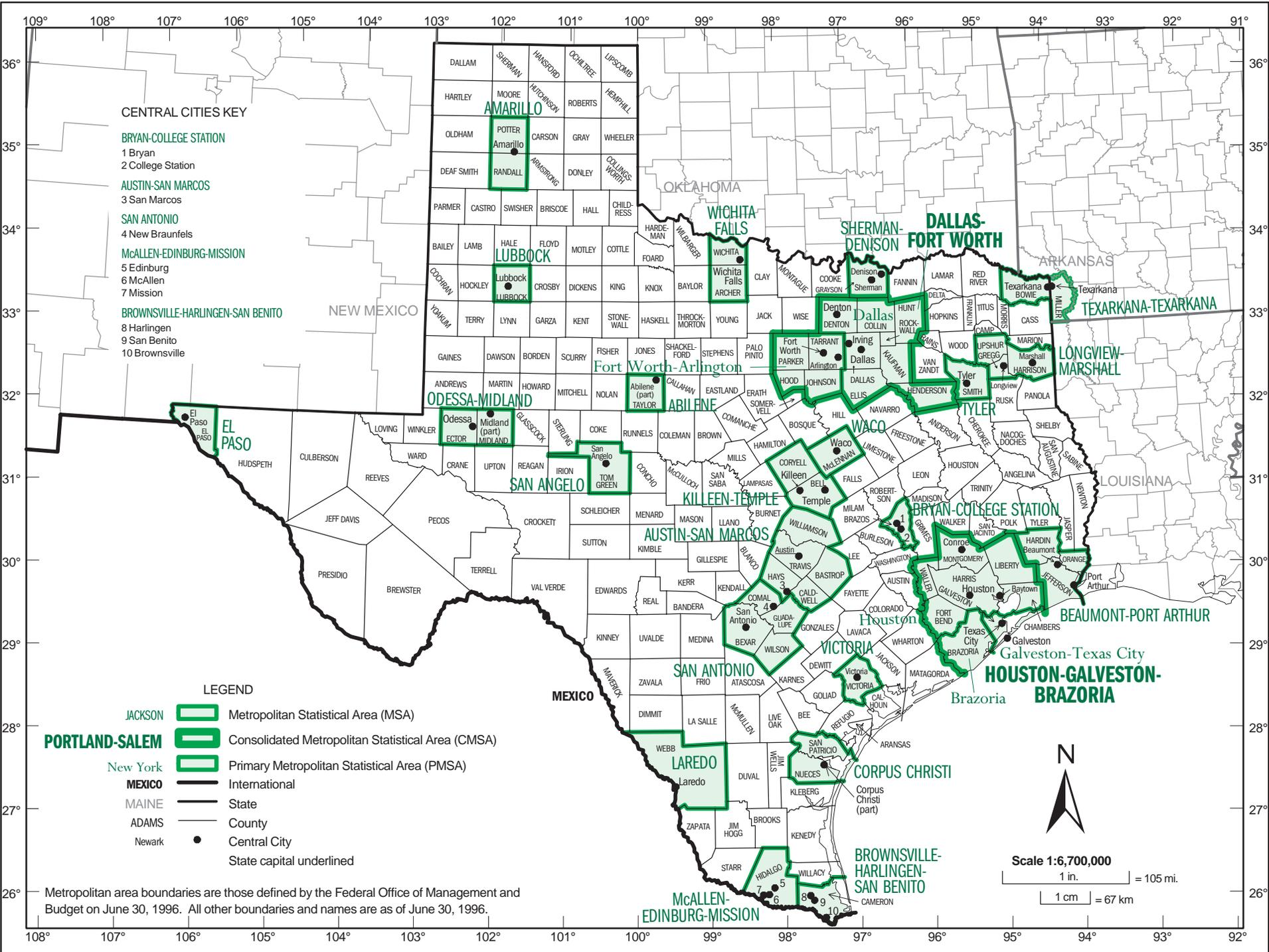
Metropolitan area boundaries are those defined by the Federal Office of Management and Budget on June 30, 1996. All other boundaries and names are as of June 30, 1996.

N

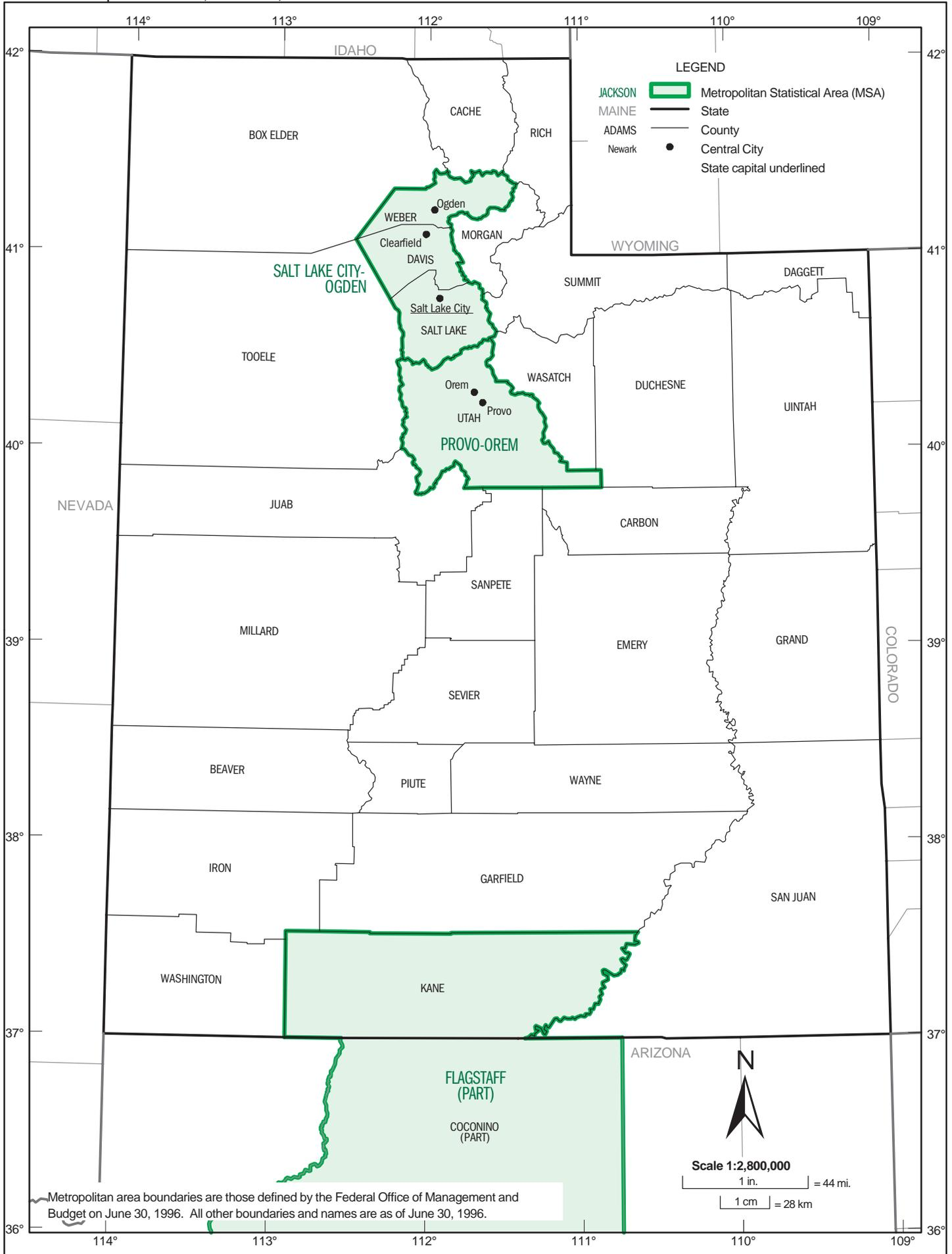
Scale 1:3,400,000

1 in. = 53 mi.

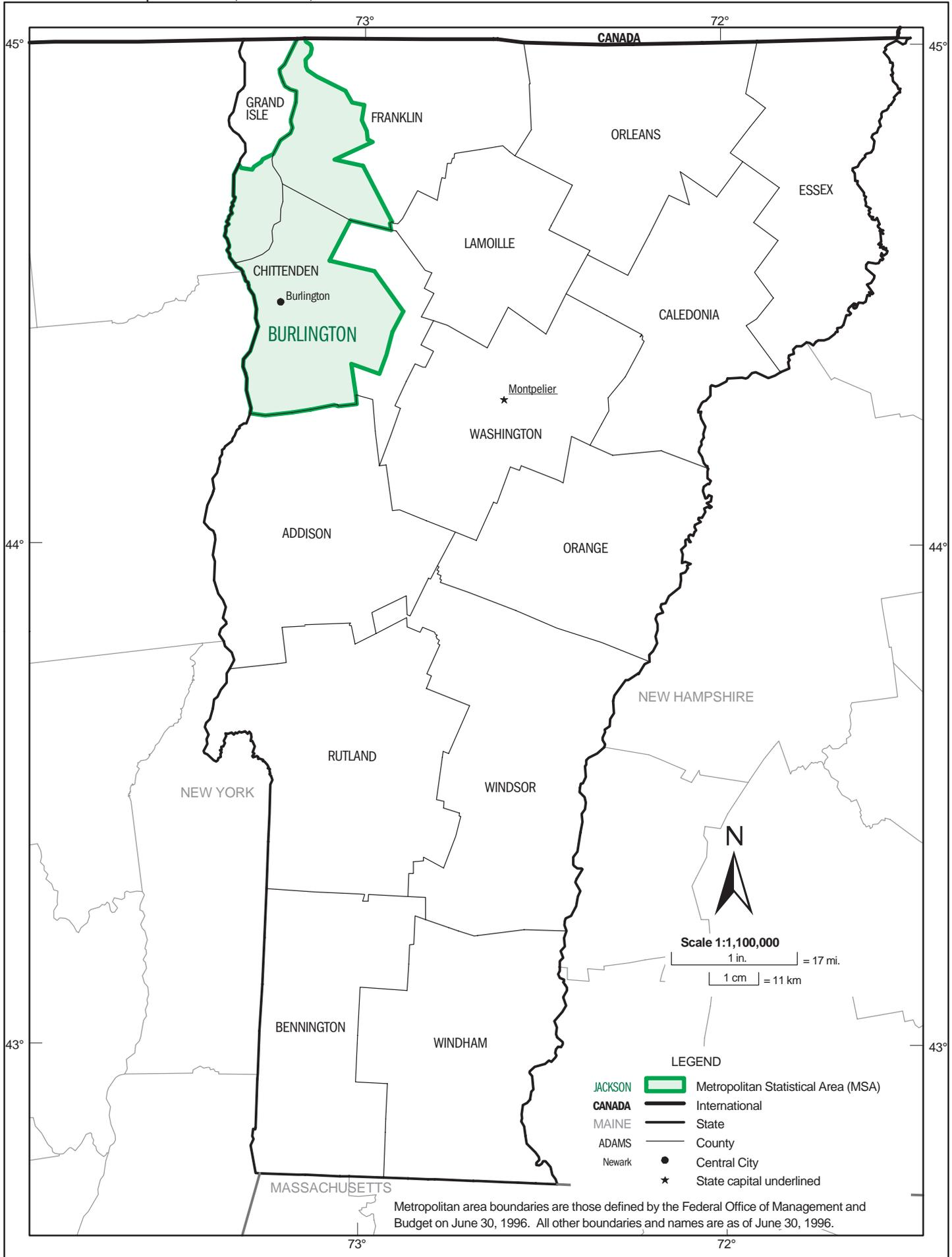
1 cm = 34 km



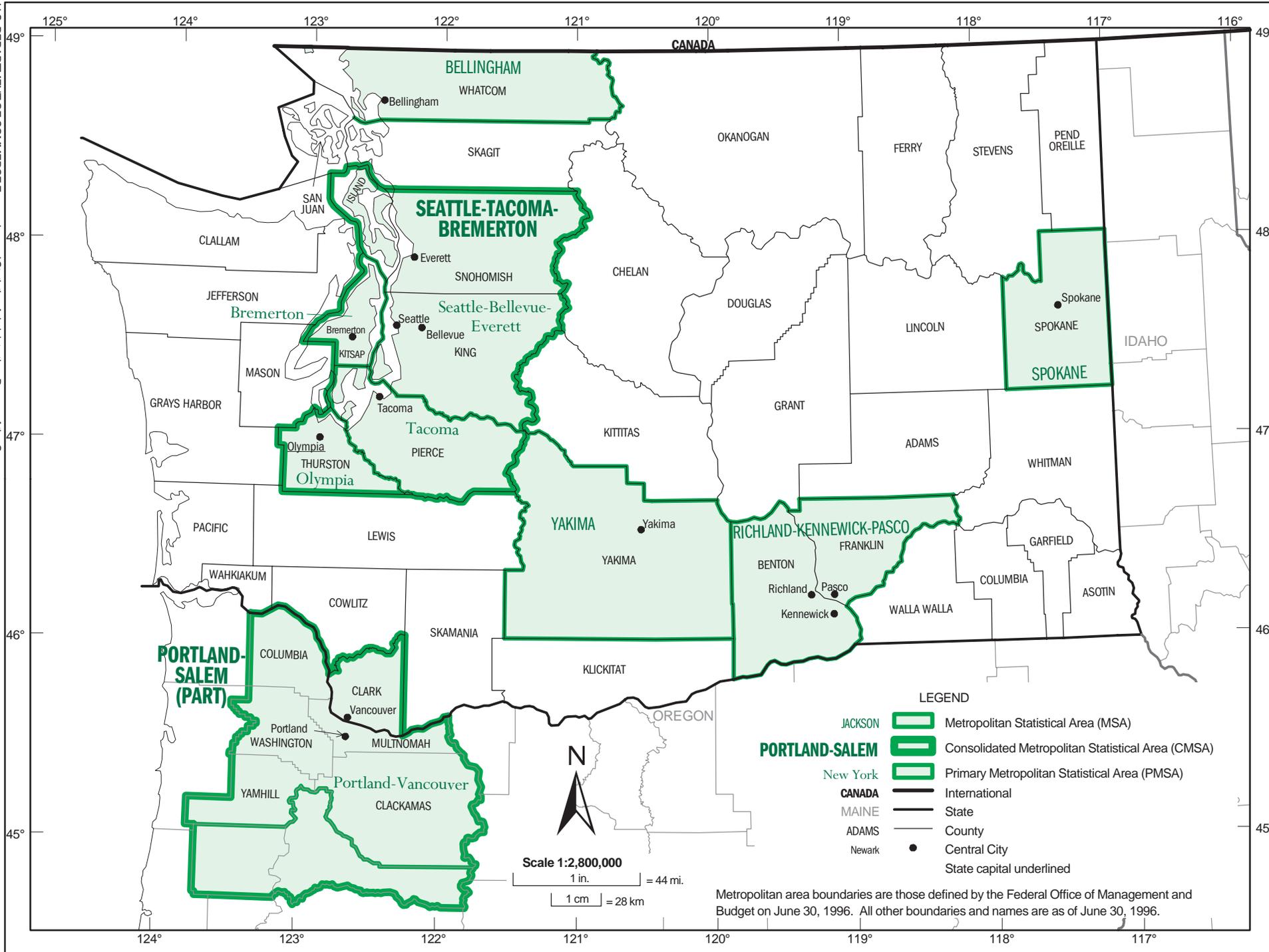
UTAH – Metropolitan Areas, Counties, and Central Cities



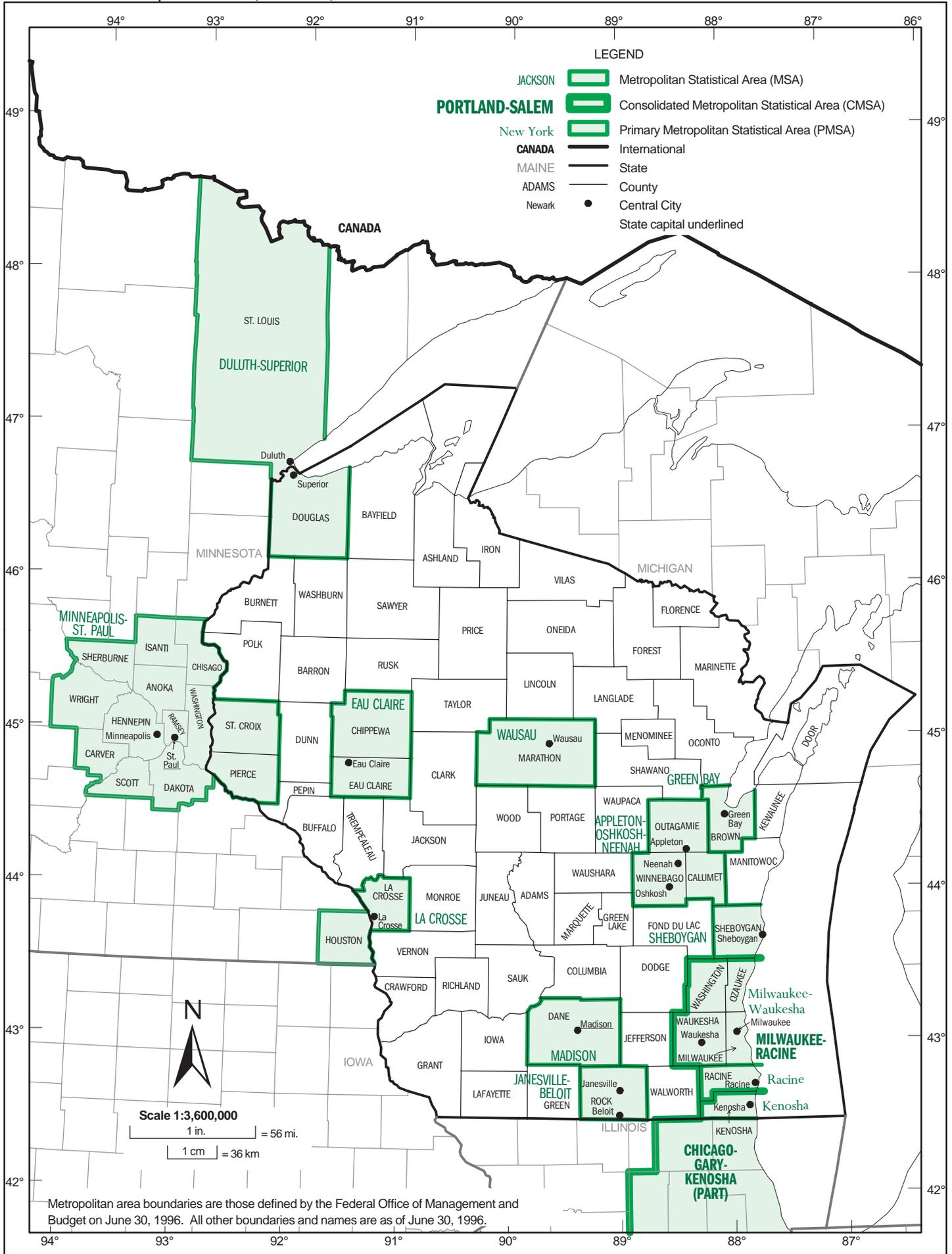
VERMONT –Metropolitan Area, Counties, and Central Cities

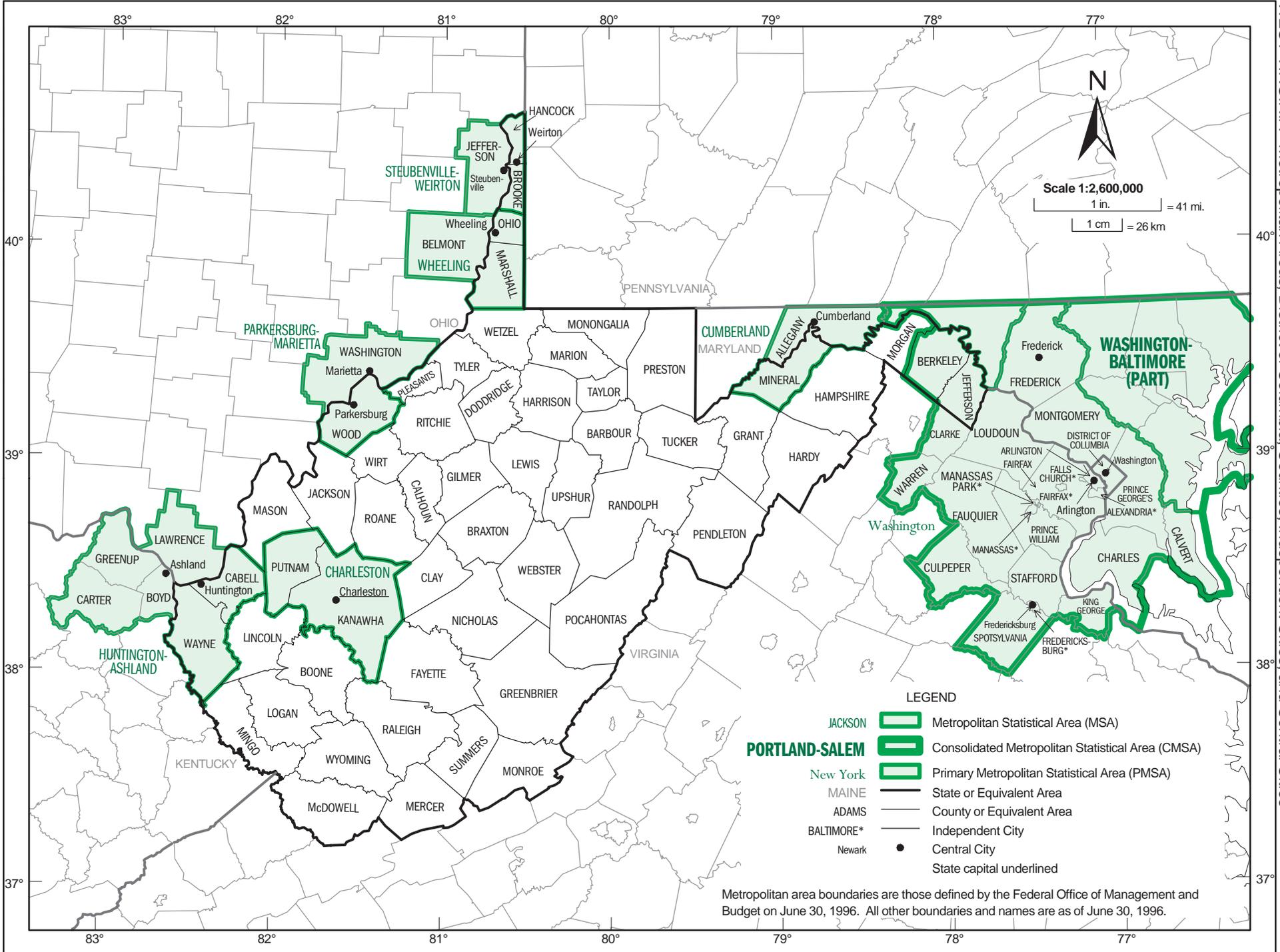


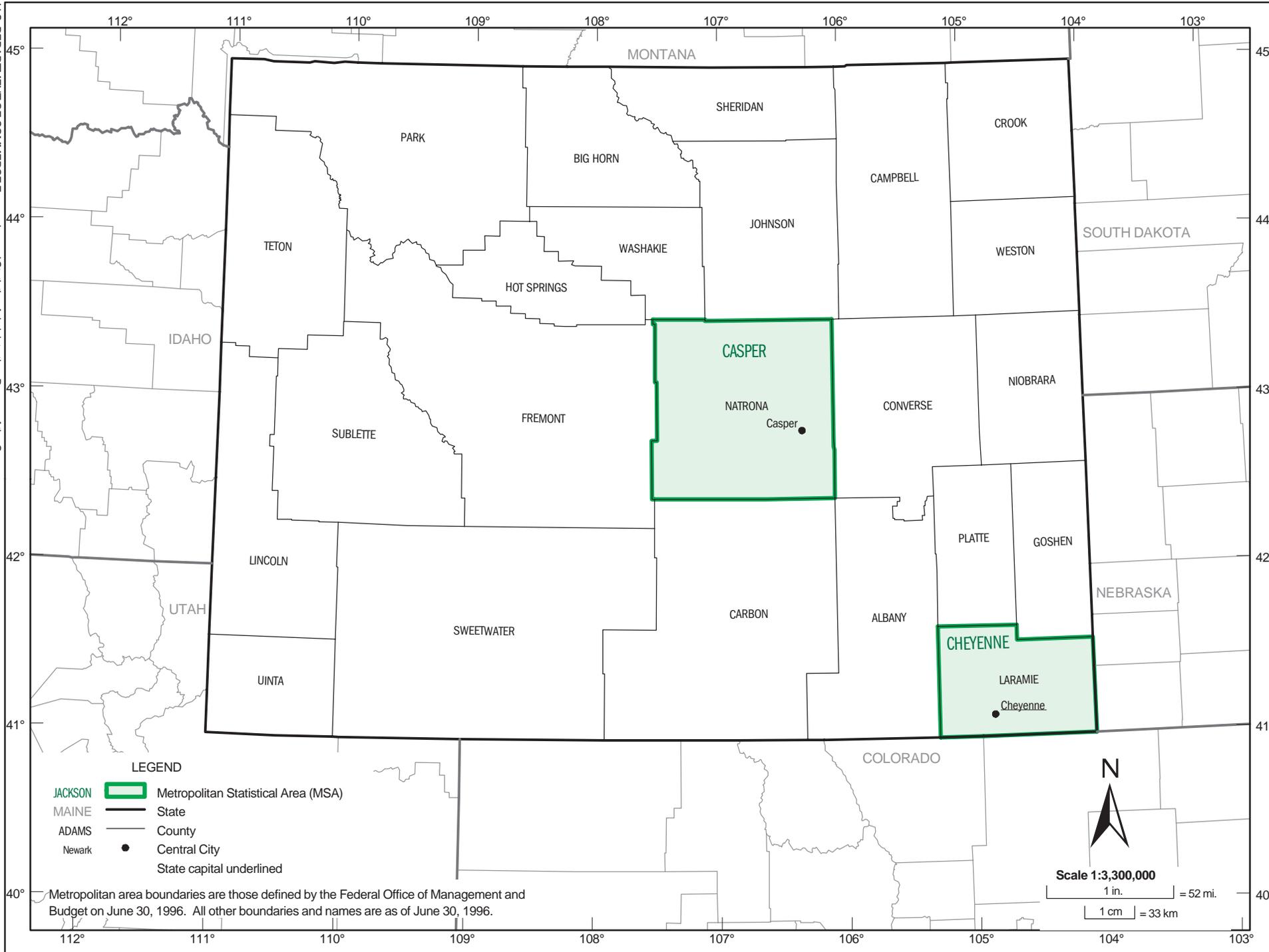
Metropolitan area boundaries are those defined by the Federal Office of Management and Budget on June 30, 1996. All other boundaries and names are as of June 30, 1996.



WISCONSIN – Metropolitan Areas, Counties, and Central Cities







LEGEND

- JACKSON Metropolitan Statistical Area (MSA)
- MAINE State
- ADAMS County
- Newark Central City
- Newark State capital underlined

Metropolitan area boundaries are those defined by the Federal Office of Management and Budget on June 30, 1996. All other boundaries and names are as of June 30, 1996.

Scale 1:3,300,000

1 in. = 52 mi.
1 cm = 33 km